# A REPORT ON DOMESTIC VIOLENCE AND RAPE STATISTICS IN KANSAS

As Reported By Law Enforcement Agencies



#### Prepared by:

Kansas Bureau of Investigation Larry Welch, Director 1620 SW Tyler Topeka, Kansas 66612 (785) 296-8200

Published September 2006

This project was supported by Grant Award No. 2005-WF-AX-0007, awarded to the State of Kansas by the Federal Office on Violence Against Women, Office of Justice Programs, U. S. Department of Justice. Points of view in this document are those of the author and do not necessarily represent the official position or policies of the U.S. Department of Justice or the Office of the Kansas Governor. This grant is administered by the Governor's Federal & Other Grants Program.

### **Table of Contents**

Table of Contents	•	•	•	•	•	•	111
Introduction	•		•		•		4
Domestic Violence	•		•				6
Kansas Domestic Violence Incident and Arrest Trend, 1993 - 2005		•					7
Kansas Domestic Violence Homicide Trend, 1993 - 2005		•	•				8
Murder, Victim / Suspect Relationship, By Age, Sex, and Race .		•	•				9
Domestic Violence Crime Clock,		•	•				10
Kansas Reported Domestic Violence Incidents by Agency, 2001 - 2	2005	•	•				11
Domestic Violence, Victim/Offender Characteristics		•					26
Domestic Violence, Relationship of Victim to Offender							27
Domestic Violence, Location of Incident		•	•				28
Domestic Violence, Weapon Used		•	•				29
Domestic Violence, Type of Injury		•	•				29
Domestic Violence, Offender Suspected of Using		•	•				30
Domestic Violence, Day of Occurrence, Chart and Graph		•	•				30
Domestic Violence, Twenty-Four Hour Trend, Chart and Graph .		•	•				31
Domestic Violence, Statute Violations		•	•			•	32
Protection From Abuse Orders		•					34
Number of Filings Trend Graph, 1992 - 2005		•	•				35
Number of Filings by County, 1992 - 2005		•	•				36
Reported Violations of Protection of Abuse by County		•	•	•	•	•	39
Protection From Stalking Act							40
Number of Filings Trend Graph 2002-2005		•	•				.41
Number of Court Filings by County							42
Stalking Act							43
Number of Violations Reported to Law Enforcement		•			•		44
Rape							45
Kansas Rape Trend, 1993- 2005, Chart and Graph							46
Rape Crime Clock							47
Kansas Reported Rape Incidents by Agency, 2001 - 2005				•			48
Rape, Victim / Offender Characteristics				•			64
Rape, Relationship of Victim to Offender							65
Rape, Location of Incident							66
Rape, Weapon Used							67
Rape, Type of Injury.							67
Rape, Day of Occurrence, Chart and Graph	•	•	•	•	•	•	68
Rape, Twenty-Four Hour Trend, Chart and Graph	•	•	•	•	•	•	69
Rape, Offender Suspected of Using							70
	•	•	•	•	•	•	, (

### Introduction

Governor Kathleen Sebelius' office administers the Federal S.T.O.P. Violence Against Women Act grant program and provided grant funds to the Kansas Bureau of Investigation (KBI) to facilitate the data entry of the Kansas Standard Offense Reports and the Kansas Standard Arrest Reports relating to crimes of domestic violence and rape. The report is based on 2005 statistical data as submitted by Kansas law enforcement agencies. This report is intended to assist agencies in strengthening the criminal justice system which holds offenders accountable for their actions and provides resources to help respond to these crimes.

The KBI compiled the following report on domestic violence and rape statistics for 2005. The data represents the truest and most accurate information available, reflecting domestic violence and rape as reported by law enforcement agencies through the Kansas Incident Based Reporting System (KIBRS). This system enables crime information from standard offense and arrest reports to be obtained manually, electronically and directly from the law enforcement agencies and provided to the KBI. This report does not claim to represent all domestic violence incidents and rapes committed throughout the State of Kansas, as it is dependent on victims to report crimes to law enforcement agencies and for these agencies to submit incident reports to the KBI. Only domestic violence and rape incident and arrest reports that were submitted to the KBI were counted for this report.

Since 1992, all Kansas law enforcement agencies have been required to make mandatory arrests for domestic violence incidents where there is probable cause that a crime was committed. Officers also are required to fill out a KIBRS report for every domestic violence incident, whether or not an arrest was made. Each law enforcement agency is required to have a written definition and policy describing its protocol for addressing domestic violence incidents. Some law enforcement agencies have accepted a narrow definition of domestic violence and, therefore, incidents and arrests may be lower than for agencies with a broader definition. This will cause variations in reporting types and numbers of incidents.

#### **OFFENSES**

The domestic violence section of the report only includes offenses that involve Group A crimes. Some of these offenses include: murder, assault, aggravated assault, assault on a law enforcement officer, aggravated assault on a law enforcement officer, battery, aggravated battery, battery on a law enforcement officer, rape, theft, unlawful deprivation of property, burglary and aggravated burglary. Violations of these specific statutes were collected because KBI's Incident Based Reporting Section enters only statistical data on Group A criminal offenses. The statutes listed in the report do not include all domestic violence related crimes, but do include the majority.

#### **DUAL ARRESTS**

The domestic violence section of the report includes "dual arrests" which refers to cases where more than one person was arrested for the same domestic violence incident. In a number of cases, this is the result of an incident where the primary aggressor cannot be determined so both parties involved are arrested. There also may be a number of cases in which multiple arrests were made at the incident because a third party may have intervened. Because of this "dual arrest" procedure, some agencies have reported more arrests than incidents in a particular year. The reporting of more arrests than incidents may have occurred because the incident report was not received or processed by the KBI until the year following the arrest or because the incident occurred in a previous year and the arrest was not made until later.

#### **TABLES AND GRAPHS**

Several tables and graphs regarding domestic violence and rape crimes, as well as victim and offenders, are included in this report. Some domestic violence and rape incidents may have had more than one offense, victim, offender, type of weapon, or victim-offender relationship. Some KIBRS reports were not filled out completely, making detailed information on the incident unknown or unavailable. In order to present the most accurate representation of domestic violence and rape, without misinterpreting the data, the information for this report was recorded as it was reported to the KBI by law enforcement agencies as of March 1, 2006.

Hopefully law enforcement agencies, domestic violence programs and sexual assault centers across the State of Kansas will work together to develop effective policies, procedures and training activities which will assist all those involved in responding to the crimes of domestic violence and rape.

#### AGENCIES NOT REPORTING COMPLETE DATA

Beginning in 2004, if an agency does not submit any data a "NR" is indicated. If an agency does not report complete data, the data is included but the agency is flagged to recognize this discrepancy. This change will more accurately depict the true arrest rates within each agency and county.

### **Domestic Violence**

In 1991, the Kansas Legislature enacted mandates that required all Kansas law enforcement agencies to adopt written policies regarding their procedures for responding to domestic violence incidents within their jurisdictions. Each law enforcement policy must include a directive that officers who have probable cause at a domestic violence incident "shall make an arrest." All standard offense reports were required to be submitted to the Kansas Bureau of Investigations (KBI) beginning in January 1992, whether or not an arrest was made. Since this legislative action, Kansas law enforcement agencies have increased arrest rates for domestic violence related crimes from 38.4 percent in 1992 to 49.0 percent in 2005.

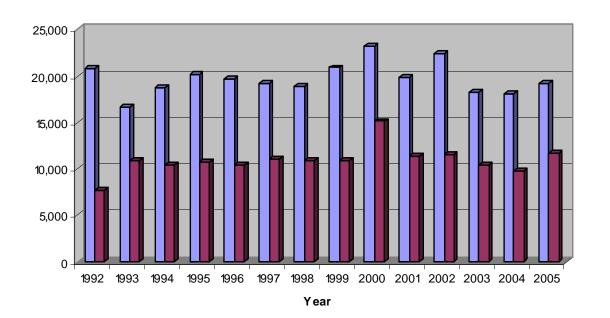
Victim and offender characteristics for domestic violence have not changed drastically. The average victim is still typically a white female between the ages of 20 and 24. The average offender is a white male between the ages of 20 and 24 and is most often the spouse/ex-spouse or boyfriend/ex-boyfriend of the victim. Saturdays and Sundays are the two days that domestic violence incidents are most likely to occur, with most incidents occurring between the hours of midnight and 4:00 a.m.

Domestic violence may be defined as any verbal and/or physical abuse ranging from simple assault to murder. More than 59.9 percent of all domestic violence incidents involve the criminal offense of battery. Battery is defined by K. S. A. 21-3412 as "intentionally or recklessly causing bodily harm to another person or intentionally causing physical contact with another person when done in a rude, insulting or angry manner." In 2001, the Kansas Legislature enacted the "domestic battery" statute which is "(1) intentionally or recklessly causing bodily harm by a family or household member against a family or household member; or (2) intentionally causing physical contact with a family or household member by a family or household member when done in a rude, insulting or angry manner."

Most domestic violence offenders use some type of bodily force against their victims with the weapon of choice being hands, fists, or feet. An incident of domestic violence most often occurs at home behind closed doors. Almost half of all victims receive physical injuries severe enough to cause visible abrasions.

#### KANSAS DOMESTIC VIOLENCE INCIDENT AND ARREST TREND 1992 - 2005

Number of	Percent of	Incidents Per / 1,000	Number of
Incidents	Change	Population	Arrests
20,817	N/A	8.3	7,721
16,690	-19.8%	6.6	10,971
18,775	12.5%	7.4	10,408
20,183	7.5%	7.9	10,740
19,653	-2.6%	7.6	10,366
19,159	-2.5%	7.4	11,083
18,966	-1.0%	7.2	10,958
20,901	10.2%	8.0	10,958
23,236	11.2%	8.6	15,136
19,870	-14.5%	7.4	11,406
22,434	12.9%	8.3	11,474
18,287	-18.5%	6.7	10,373
18,042	-1.3%	6.7	9,833
19,222	6.5%	7.0	11,742
	of Incidents  20,817 16,690 18,775 20,183 19,653 19,159 18,966 20,901 23,236 19,870 22,434 18,287 18,042	of Incidents         of Change           20,817         N/A           16,690         -19.8%           18,775         12.5%           20,183         7.5%           19,653         -2.6%           19,159         -2.5%           18,966         -1.0%           20,901         10.2%           23,236         11.2%           19,870         -14.5%           22,434         12.9%           18,287         -18.5%           18,042         -1.3%	of Incidents         of Change         Per / 1,000 Population           20,817         N/A         8.3           16,690         -19.8%         6.6           18,775         12.5%         7.4           20,183         7.5%         7.9           19,653         -2.6%         7.6           19,159         -2.5%         7.4           18,966         -1.0%         7.2           20,901         10.2%         8.0           23,236         11.2%         8.6           19,870         -14.5%         7.4           22,434         12.9%         8.3           18,287         -18.5%         6.7           18,042         -1.3%         6.7

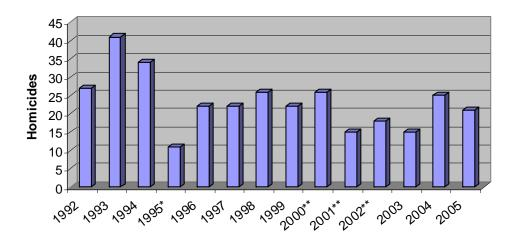




#### KANSAS DOMESTIC VIOLENCE HOMICIDE TREND 1992 - 2005

Since 1992, Kansas law enforcement agencies have been required to submit a standard offense report to the KBI on domestic violence incidents whether or not an arrest was made. The intent of the law was to collect information and respond to domestic violence among adult intimates and adult family members. The following chart indicates the number of domestic violence homicides that occurred in Kansas between 1992 - 2005. The victims included are spouses, former spouses, persons in intimate relationships whether on-going or in the past, and persons 18 years of age or older who are blood or step related to one another.

Children who have been killed in a domestic violence situation are not reported in this statistical information. Cases involving children are reviewed by the State Child Death Review Board (SCDRB) and statistical information can be found in the SCDRB report at <a href="https://www.ksag.org">www.ksag.org</a>.



	DV	Percent of	Incidents Per / 1,000	Total	% DV
Year	Homicides	Change	Population	Homicides	Related
1992	27	N/A	0.01	NA	NA
1993	41	51.9%	0.02	NA	NA
1994	34	-17.1%	0.01	NA	NA
1995*	11	-67.6%	0.00	72	15.28%
1996	22	100.0%	0.01	159	13.84%
1997	22	0.0%	0.01	150	14.67%
1998	26	18.2%	0.01	172	15.12%
1999	22	-15.4%	0.01	Incomplete	NA
2000**	26	18.2%	0.01	156	16.67%
2001**	15	-42.3%	0.01	142	10.56%
2002**	18	20.0%	0.01	Incomplete	NA
2003	15	-16.7%	0.01	121	12.40%
2004	25	66.7%	0.01	122	20.49%
2005	21	-16.0%	0.01	107	19.63%

<sup>\*</sup>Only the first six months of 1995 were captured by the current data base.

<sup>\*\*</sup>No DV murder report received from Kansas City Police Department in 2001 and 2002 or the Lawrence Police Department in 2000.



#### Domestic Violence Homicides Victim/Suspect Relationship Age, Sex and Race 2005

Victim	Victim	Victim	Relationship Of Victim	Location	Weapon	Circumstance	Suspect	Suspect	Suspect
Race	Sex	Age	to Suspect	of Offense	Used		Race	Sex	Age
W	F	38	Spouse	Residence	Handgun	Argument	W	M	39
W	F	36	Parent	Residence	Personal Weapons	Argument	W	M	36
W	F	78	Spouse		Personal Weapons	Argument	W	M	80
В	M	82	Grandparent	Residence	Knife	Other Felony	В	F	33
W	M	43	Parent	Residence	Shotgun	Argument	W	M	10
В	M	29	Boyfriend/Girlfriend		Knife	Lover's Quarrel	В	F	26
W	F	28	Sibling	Residence	Fire	Argument	W	M	38
В	M	26	Boyfriend/Girlfriend		Knife	Lover's Quarrel	В	F	18
В	F	22	Boyfriend/Girlfriend	Residence	Handgun	Lover's Quarrel	В	M	25
W	F	35	Spouse	Residence	Rifle	Argument	W	M	38
W	F	30	Boyfriend/Girlfriend	Residence	Handgun	Lover's Quarrel	W	M	38
W	F	41	Spouse		Shotgun	Lover's Quarrel	W	M	44
В	M	25	Otherwise Known		Handgun	Argument	В	M	33
В	M	50	Step Parent		Knife	Argument	В	M	14
В	F	21	Boyfriend/Girlfriend	Alley	Handgun	Argument	В	M	21
Α	F	55	Parent	Residence	Knife	Argument	Α	F	16
W	F	30	Boyfriend/Girlfriend		Knife	Lover's Quarrel	W	M	23
W	F	56	Parent	Residence	Personal Weapons	Argument	W	M	40
W	M	42	Spouse	Residence	Knife	Lover's Quarrel	W	F	33
W	F	49	Parent	Residence	Knife	Argument	W	M	25
W	F	21	Boyfriend/Girlfriend	Rural Rd	Asphyxiation	Lover's Quarrel	W	M	32

**Total Victims: 21** 

Total Murders reported in Kansas in 2005 was: 107

Children who have been killed in a domestic violence situation are not reported in this statistical information. Cases involving children are reviewed by the State Child Death Review Board (SCDRB) and statistical information can be found in the SCDRB report at www.ksag.org

## Domestic Violence Crime Clock 2005

One Domestic Violence Murder Occurred Every 17.4 Days. One **Domestic Violence** Incident Occurred Every 27 Minutes, 20 Seconds. Law Enforcement Made One Domestic Violence Arrest Every 44 Minutes, 48 Seconds.

These crime clocks should be viewed with care. Being the most aggregate representation of crime data, it is designed to convey the annual crime experience by showing the relative frequency of occurrence of crime incident. This mode of display should not be taken to imply a regularity in the commission of these incidents; rather, it represents the annual ratio of crime to fixed time intervals.

Reporting Agency	2003 Incidents	2003* Arrests	2003 Incidents With Dual Arrests	Arrest Percent	2004 Incidents	2004* Arrests	2004 Incidents With Dual Arrests	Arrest Percent	2005 Incidents	2005* Arrests	2005 Incidents With Dual Arrests	Arrest Percent
Allen County												
Sheriff	19	11	1	52.6%	NR	NR	NR	NR	22	16	0	72.7%
Humboldt Pd	18	17	2	83.3%	9	9	1	88.9%	11	9	2	63.6%
Iola Pd	50	38	5	66.0%	NR	NR	NR	NR	58	49	3	79.3%
County Total	87	66	8	66.7%	9	9	1	88.9%	91	74	5	75.8%
Anderson County												
Sheriff	12	9	2	58.3%	14	11	1	71.4%	14	10	1	64.3%
Garnett Pd	21	21	3	85.7%	22	18	3	68.2%	12	14	4	83.3%
County Total	33	30	5	75.8%	36	29	4	69.4%	26	24	5	73.1%
Atchison County												
Sheriff	17	14	3	64.7%	20	15	4	55.0%	26	26	4	84.6%
Atchison Pd	87	54	6	55.2%	83	52	4	57.8%	64	37	2	54.7%
County Total	104	68	9	56.7%	103	67	8	57.3%	90	63	6	63.3%
Barber County												
Sheriff	6	2	0	33.3%	0	0	0	NA	4	3	0	75.0%
Kiowa Pd	1	0	0	0.0%	1	0	0	0.0%	1	1	0	100.0%
Medicine Lodge Pd**	0	0	0	NA	NR	NR	NR	NR	NR	NR	NR	NR
<b>County Total</b>	7	2	0	28.6%	1	0	0	0.0%	5	4	0	80.0%
<b>Barton County</b>												
Sheriff***	28	21	0	75.0%	23	6	2	17.4%	25	2	1	4.0%
Ellinwood Pd**	14	11	1	71.4%	14	10	1	64.3%	NR	NR	NR	NR
Great Bend Pd***	116	71	9	53.4%	NR	NR	NR	NR	278	127	14	40.6%
Hoisington Pd***	15	13	0	86.7%	19	19	2	89.5%	6	6	0	100.0%
Claflin Pd**	2	2	0	100.0%	3	2	0	66.7%	NR	NR	NR	NR
County Total	175	118	10	61.7%	59	37	5	54.2%	309	135	15	38.8%
<b>Bourbon County</b>												
Sheriff	7	3	0	42.9%	13	5	0	38.5%	24	10	0	41.7%
Fort Scott Pd #	103	45	2	41.7%	88	57	4	60.2%	75	40	5	46.7%
County Total	110	48	2	41.8%	101	62	4	57.4%	99	50	5	45.5%
<b>Brown County</b>												
Sheriff	14	10	1	64.3%	19	14	4	52.6%	10	6	0	60.0%
Hiawatha Pd	32	15	0	46.9%	23	18	2	69.6%	21	10	1	42.9%
Horton Pd	13	7	0	53.8%	11	11	2	81.8%	12	12	1	91.7%
<b>County Total</b>	59	32	1	52.5%	53	43	8	66.0%	43	28	2	60.5%

Kansas Reported Domestic Violence Incidents by Agency 2003-2005

			2003 Incidents				2004 Incidents				2005 Incidents	Incidents
Reporting Agency	2003 Incidents	2003* Arrests	With Dual Arrests	Arrest Percent	2004 Incidents	2004* Arrests	With Dual Arrests	Arrest Percent	2005 Incidents	2005* Arrests	With Dual Arrests	Arrest Percent
Butler County												
Sheriff	92	53	6	51.1%	58	35	6	50.0%	74	53	4	66.2%
Augusta Pd	95	61	6	57.9%	50	36	3	66.0%	51	27	5	43.1%
El Dorado Pd	76	86	12	97.4%	93	99	19	86.0%	111	115	16	89.2%
Towanda Pd	1	1	0	100.0%	4	5	1	100.0%	3	4	1	100.0%
Andover Pd	37	29	6	62.2%	21	22	4	85.7%	29	18	1	58.6%
Rose Hill Pd	19	10	0	52.6%	11	9	2	63.6%	8	8	2	75.0%
Leon Pd #	3	3	0	100.0%	0	0	0	NA	1	0	0	NA
County Total	323	243	30	65.9%	237	206	35	72.2%	277	225	29	70.8%
<b>Chase County</b>												
Sheriff	1	0	0	0.0%	4	4	0	100.0%	7	3	0	42.9%
<b>County Total</b>	1	0	0	0.0%	4	4	0	100.0%	7	3	0	42.9%
Chatauqua County												
Sheriff	17	9	0	52.9%	17	11	0	64.7%	10	8	2	60.0%
Sedan Pd #	4	1	0	25.0%	3	1	0	33.3%	2	2	0	100.0%
Cedarvale Pd #	1	0	0	0.0%	0	0	0	NA	0	0	0	NA
County Total	22	10	0	45.5%	20	12	0	60.0%	12	10	2	66.7%
<b>Cherokee County</b>												
Sheriff #	39	23	0	59.0%	38	21	2	50.0%	48	31	3	58.3%
Columbus Pd	29	14	0	48.3%	19	21	5	84.2%	20	16	0	80.0%
Galena Pd	38	23	0	60.5%	38	29	4	65.8%	27	21	1	74.1%
Baxter Springs Pd	21	16	1	71.4%	33	30	3	81.8%	24	26	3	95.8%
Weir Pd	1	1	0	100.0%	1	1	0	100.0%	2	2	0	100.0%
County Total	128	77	1	59.4%	129	102	14	68.2%	121	96	7	73.6%
<b>Cheyenne County</b>												
Sheriff	1	0	0	0.0%	2	2	0	100.0%	1	1	0	100.0%
St. Francis Pd	0	0	0	NA	1	1	0	100.0%	1	0	0	0.0%
County Total	1	0	0	0.0%	3	3	0	0.0%	2	1	0	50.0%
Clark County												
Sheriff	2	2	0	100.0%	0	0	0	NA	2	0	0	0.0%
<b>County Total</b>	2	2	0	100.0%	0	0	0	NA	2	0	0	0.0%
Clay County												
Sheriff	9	4	0	44.4%	9	8	1	77.8%	12	13	3	83.3%
Clay Center Pd	19	11	1	52.6%	23	20	1	82.6%	22	19	2	77.3%
Wakefield Pd	1	0	0	0.0%	5	1	0	20.0%	4	0	0	0.0%
County Total	29	15	1	48.3%	37	29	2	73.0%	38	32	5	71.1%

			2003 Incidents				2004 Incidents				2005 Incidents	Incidents
Reporting Agency	2003 Incidents	2003* Arrests	With Dual Arrests	Arrest Percent	2004 Incidents	2004* Arrests	With Dual Arrests	Arrest Percent	2005 Incidents	2005* Arrests	With Dual Arrests	Arrest Percent
<b>Cloud County</b>												
Sheriff	6	4	0	66.7%	1	0	0	0.0%	3	1	0	33.3%
Concordia Pd	20	14	0	70.0%	27	18	1	63.0%	37	31	3	75.7%
<b>County Total</b>	26	18	0	69.2%	28	18	1	60.7%	40	32	3	72.5%
<b>Coffey County</b>												
Sheriff	14	9	0	64.3%	11	9	1	72.7%	9	9	0	100.0%
Burlington Pd #	6	5	0	83.3%	3	2	0	66.7%	6	5	0	83.3%
Lebo Pd	0	0	0	NA	0	0	0	NA	1	1	0	100.0%
<b>County Total</b>	20	14	0	70.0%	14	11	1	71.4%	16	15	0	93.8%
Commanche County												
Sheriff **	NR	NR	NR	NR	5	4	1	60.0%	NR	NR	NR	NR
Coldwater Pd	NR	NR	NR	NR	NR	NR	NR	NR	0	0	0	NA
Protection Marshall **	1	1	0	100.0%	1	1	0	100.0%	NR	NR	NR	NR
<b>County Total</b>	1	1	0	100.0%	6	5	1	66.7%	0	0	0	0.0%
<b>Cowley County</b>												
Sheriff	70	49	11	54.3%	62	44	10	54.8%	65	50	8	64.6%
Arkansas City Pd	258	129	14	44.6%	244	117	13	42.6%	271	110	5	38.7%
Winfield Pd	98	93	11	83.7%	65	75	14	93.8%	87	48	7	47.1%
Burden Pd **	2	0	0	0.0%	3	1	0	33.3%	NR	NR	NR	NR
Udall Pd **	4	4	0	100.0%	4	3	0	75.0%	NR	NR	NR	NR
<b>County Total</b>	432	275	36	55.3%	378	240	37	53.7%	423	208	20	44.4%
Crawford County												
Sheriff	65	59	9	76.9%	75	55	5	66.7%	66	43	1	63.6%
Pittsburg Pd	221	83	9	33.5%	219	109	3	48.4%	223	114	8	47.5%
Arma Pd	16	15	2	81.3%	19	11	1	52.6%	18	16	1	83.3%
Girard Pd	13	8	0	61.5%	25	15	0	60.0%	26	17	2	57.7%
Frontenac Pd	16	12	1	68.8%	19	16	2	73.7%	9	8	1	77.8%
Cherokee Pd **	1	1	0	100.0%	0	0	0	NA	NR	NR	NR	NR
Pittsburg State University Pd		0	0	0.0%	1	0	0	0.0%	2	1	0	50.0%
Mulberry Pd	0	0	0	NA	7	4	0	57.1%	6	6	1	83.3%
County Total	333	178	21	47.1%	365	210	11	54.5%	350	205	14	54.6%
Decatur County												
Sheriff	1	1	0	100.0%	3	3	0	100.0%	0	0	0	NA
Oberlin Pd	0	0	0	NA	1	1	0	100.0%	2	1	0	50.0%
County Total	1	1	0	NA	4	4	0	100.0%	2	1	0	50.0%

Kansas Reported Domestic Violence Incidents by Agency 2003-2005

Reporting Agency	2003 Incidents	2003* Arrests	2003 Incidents With Dual Arrests	Arrest Percent	2004 Incidents	2004* Arrests	2004 Incidents With Dual Arrests	Arrest Percent	2005 Incidents	2005* Arrests	2005 Incidents With Dual Arrests	Incidents Arrest Percent
<b>Dickinson County</b>												
Sheriff	19	15	2	68.4%	11	10	0	90.9%	21	14	0	66.7%
Abilene Pd	30	15	0	50.0%	46	32	2	65.2%	28	21	0	75.0%
Herington Pd	13	11	1	76.9%	8	7	1	75.0%	16	16	3	81.3%
Chapman Pd	3	2	0	66.7%	8	8	1	87.5%	4	6	3	75.0%
County Total	65	43	3	61.5%	73	57	4	72.6%	69	57	6	73.9%
<b>Doniphan County</b>												
Sheriff	6	2	0	33.3%	12	11	0	91.7%	11	4	0	36.4%
Elwood Pd	9	9	0	100.0%	13	12	2	76.9%	13	13	3	76.9%
Troy Pd	0	0	0	NA	1	1	0	100.0%	1	1	0	100.0%
Wathena Pd	12	11	0	91.7%	9	5	0	55.6%	3	3	0	100.0%
Highland Pd #	2	1	0	50.0%	1	0	0	0.0%	0	0	0	NA
County Total	29	23	0	79.3%	36	29	2	75.0%	28	21	3	64.3%
<b>Douglas County</b>												
Sheriff	41	19	1	43.9%	31	15	0	48.4%	40	28	4	60.0%
Lawrence Pd	372	206	21	49.7%	433	269	24	56.6%	439	275	21	57.9%
Kansas University Pd	7	6	1	71.4%	9	3	0	33.3%	6	5	0	83.3%
Baldwin City Pd	42	9	1	19.0%	18	5	0	27.8%	9	6	1	55.6%
Eudora Pd	39	28	4	61.5%	21	19	1	85.7%	29	16	1	51.7%
<b>County Total</b>	501	268	28	47.9%	512	311	25	55.9%	523	330	27	57.9%
<b>Edwards County</b>												
Sheriff	1	1	0	100.0%	5	5	3	40.0%	4	4	0	100.0%
Kinsley Pd **	6	5	0	83.3%	0	0	0	0.0%	NR	NR	NR	NR
County Total	7	6	0	85.7%	5	5	3	40.0%	4	4	0	100.0%
Elk County												
Sheriff	10	7	0	70.0%	18	13	1	66.7%	13	8	0	61.5%
County Total	10	7	0	70.0%	18	13	1	66.7%	13	8	0	61.5%
Ellis County												
Sheriff	16	12	1	68.8%	18	14	2	66.7%	8	5	2	37.5%
Hays Pd	88	74	9	73.9%	78	71	9	79.5%	70	55	5	71.4%
Ellis Pd	0	0	0	NA	1	1	0	100.0%	5	6	2	80.0%
Fort Hays State University Po	d 1	1	0	100.0%	0	0	0	NA	0	0	0	NA
County Total	105	87	10	73.3%	97	86	11	77.3%	83	66	9	68.7%

			2003 Incidents				2004 Incidents				2005 Incidents	Incidents
Reporting Agency	2003 Incidents	2003* Arrests	With Dual Arrests	Arrest Percent	2004 Incidents	2004* Arrests	With Dual Arrests	Arrest Percent	2005 Incidents	2005* Arrests	With Dual Arrests	Arrest Percent
Ellsworth County												
Sheriff	11	4	1	27.3%	4	4	1	75.0%	7	5	1	57.1%
Ellsworth Pd	5	4	1	60.0%	2	1	0	50.0%	6	4	0	66.7%
Wilson Pd #	1	0	0	0.0%	1	1	0	100.0%	NR	NR	NR	NR
Kanoplis Pd #	1	0	0	0.0%	0	0	0	0.0%	NR	NR	NR	NR
<b>County Total</b>	18	8	2	33.3%	7	6	1	71.4%	13	9	1	61.5%
<b>Finney County</b>												
Sheriff	84	53	3	59.5%	70	71	11	85.7%	60	57	5	86.7%
Garden City Pd	333	316	48	80.5%	251	260	57	80.9%	219	207	38	77.2%
Holcomb Pd	1	0	0	0.0%	0	0	0	0.0%	5	7	2	100.0%
County Total	418	369	51	76.1%	321	331	68	81.9%	284	271	45	79.6%
Ford County												
Sheriff	21	18	2	76.2%	17	14	0	82.4%	5	3	0	60.0%
Dodge City Pd	202	178	23	76.7%	204	203	43	78.4%	236	205	30	74.2%
County Total	223	196	25	76.7%	221	217	43	78.7%	241	208	30	73.9%
Franklin County												
Sheriff	56	43	5	67.9%	68	44	3	60.3%	74	53	5	64.9%
Ottawa Pd	83	58	8	60.2%	98	73	8	66.3%	92	73	9	69.6%
Wellsville Pd	4	3	1	50.0%	5	8	3	100.0%	8	7	1	75.0%
Pomona Pd **	0	0	0	NA	NR	NR	NR	NR	NR	NR	NR	NR
Richmond Pd	0	0	0	NA	1	1	0	100.0%	0	0	0	NA
County Total	143	104	14	62.9%	172	126	14	65.1%	174	133	15	67.8%
Geary County									_			40.0
Sheriff	8	3	1	25.0%	9	6	0	66.7%	5	2	0	40.0%
Junction City Pd	303	194	18	58.1%	287	166 9	18	51.6%	299	144	18	42.1%
Grandview Plaza Pd	10 <b>321</b>	0 <b>197</b>	0 <b>19</b>	0.0% <b>55.5%</b>	15 <b>311</b>	9 <b>181</b>	1 <b>19</b>	53.3% <b>52.1%</b>	21 <b>325</b>	16 <b>162</b>	1 <b>19</b>	71.4% <b>44.0%</b>
County Total	321	197	19	33.3%	311	181	19	52.1%	343	102	19	44.0%
<b>Gove County</b>												
Sheriff	4	2	0	50.0%	3	1	0	33.3%	2	0	0	0.0%
County Total	4	2	0	50.0%	3	1	0	33.3%	2	0	0	0.0%
<b>Graham County</b>												
Sheriff	0	0	0	NA	1	1	0	100.0%	1	1	0	100.0%
Hill City Pd	1	0	0	0.0%	0	0	0	NA	1	0	0	0.0%
County Total	1	0	0	0.0%	1	1	0	100.0%	2	1	0	50.0%
<b>Grant County</b>												
Sheriff	17	11	1	58.8%	16	6	0	37.5%	9	6	0	66.7%
Ulysses Pd	24	18	1	70.8%	71	35	7	39.4%	40	21	3	45.0%
County Total	41	29	2	65.9%	87	41	7	39.1%	49	27	3	49.0%

Reporting Agency	2003 Incidents	2003* Arrests	2003 Incidents With Dual Arrests	Arrest Percent	2004 Incidents	2004* Arrests	2004 Incidents With Dual Arrests	Arrest Percent	2005 Incidents	2005* Arrests	2005 Incidents With Dual Arrests	Incidents Arrest Percent
Gray County												
Sheriff #	5	6	1	100.0%	7	8	2	85.7%	11	7	2	45.5%
Cimarron Pd **	0	0	0	NA	1	1	0	100.0%	NR	NR	NR	NR
<b>County Total</b>	5	6	1	100.0%	8	9	2	87.5%	11	7	2	45.5%
<b>Greeley County</b>												
Sheriff	4	3	0	75.0%	1	1	0	100.0%	2	2	0	100.0%
<b>County Total</b>	4	3	0	75.0%	1	1	0	100.0%	2	2	0	100.0%
<b>Greenwood County</b>												
Sheriff	20	13	0	65.0%	13	10	0	76.9%	19	15	0	78.9%
<b>County Total</b>	20	13	0	65.0%	13	10	0	76.9%	19	15	0	78.9%
<b>Hamilton County</b>												
Sheriff	5	4	0	80.0%	1	1	0	100.0%	10	7	1	60.0%
County Total	5	4	0	80.0%	1	1	0	100.0%	10	7	1	60.0%
Harper County												
Sheriff	2	2	0	100.0%	4	3	0	75.0%	4	1	0	25.0%
Anthony Pd	2	0	0	0.0%	8	1	0	12.5%	8	6	0	75.0%
Attica Pd	0	0	0	NA	1	0	0	0.0%	0	0	0	NA
Harper Pd	5	2	0	40.0%	7	0	0	0.0%	8	5	0	62.5%
County Total	9	4	0	44.4%	20	4	0	20.0%	20	12	0	60.0%
Harvey County												
Sheriff	17	14	4	58.8%	17	14	2	70.6%	12	10	3	58.3%
Newton Pd	130	67	10	43.8%	103	69	10	57.3%	125	97	14	66.4%
Hesston Pd	5	5	0	100.0%	8	6	1	62.5%	6	7	2	83.3%
Halstead Pd	10	10	1	90.0%	4	4	0	100.0%	7	8	1	100.0%
Burrton Pd	7	5	0	71.4%	10	10	1	90.0%	11	11	1	90.9%
<b>County Total</b>	169	101	15	50.9%	142	103	14	62.7%	161	133	21	69.6%
Haskell County												
Sheriff	12	12	2	83.3%	10	8	0	80.0%	9	7	0	77.8%
<b>County Total</b>	12	12	2	83.3%	10	8	0	80.0%	9	7	0	77.8%
<b>Hodgeman County</b>												
Sheriff	11	7	0	63.6%	7	6	0	85.7%	13	12	2	76.9%
County Total	11	7	0	63.6%	7	6	0	85.7%	13	12	2	76.9%

			2003 Incidents				2004 Incidents				2005 Incidents	Incidents
Reporting Agency	2003 Incidents	2003* Arrests	With Dual Arrests	Arrest Percent	2004 Incidents	2004* Arrests	With Dual Arrests	Arrest Percent	2005 Incidents	2005* Arrests	With Dual Arrests	Arrest Percent
Jackson County Sheriff	57	42	2	70.20/	55	46	9	67.20/	20	20	2	72.70/
Holton Pd	57 43	42 53	2 11	70.2% 97.7%	55 44	51	10	67.3% 93.2%	38 27	30 26	2 2	73.7% 88.9%
Hoyt Pd #	1	1	0	100.0%	0	0	0	93.2% NA	0	0	0	NA
County Total	101	96	13	82.2%	99	<b>97</b>	19	78.8%	<b>65</b>	56	4	80.0%
1	101	20	13	02.2 /0	"	91	19	70.0 70	03	30	7	00.0 /0
Jefferson County												
Sheriff	89	47	3	49.4%	64	50	8	65.6%	47	39	7	68.1%
Valley Falls Pd	0	0	0	NA	2	2	0	100.0%	0	0	ó	NA
Meriden Pd	1	0	0	0.0%	0	0	0	NA	0	0	0	NA NA
McLouth Pd	3	0	0	0.0%	0	0	0	NA	3	3	1	66.7%
Nortonville Pd **	2	0	0	0.0%	NR	NR	NR	NR	NR	NR	NR	NR
Oskaloosa Pd	2	2	1	50.0%	0	0	0	NA	0	0	0	NA
Winchester Pd	0	0	0	NA	1	0	0	0.0%	0	0	0	NA
Perry Pd	0	0	0	NA	1	0	0	0.0%	2	1	0	50.0%
County Total	97	49	4	46.4%	68	52	8	64.7%	52	43	8	67.3%
County Total	,,		•	10.170	00	~ <b>~</b>	Ü	011770	~ <b>~</b>		Ü	07.070
Jewell County												
Sheriff**	1	0	0	NR	NR	NR	NR	NR	NR	NR	NR	NR
County Total	1	0	0	NR	NR	NR	NR	NR	NR	NR	NR	NR
·												
Johnson County												
Sheriff***	49	13	0	26.5%	51	29	4	49.0%	32	20	1	59.4%
Fairway Pd	3	0	0	0.0%	2	2	0	100.0%	1	1	0	100.0%
Leawood Pd***	65	34	0	52.3%	NR	NR	NR	NR	38	21	0	55.3%
Merriam Pd	159	95	9	54.1%	150	82	4	52.0%	117	76	3	62.4%
Mission Pd	87	39	2	42.5%	70	24	2	31.4%	82	39	1	46.3%
Olathe Pd***	678	700	90	90.0%	649	159	12	22.7%	697	179	7	24.7%
Overland Park Pd***	678	406	25	56.2%	766	554	24	69.2%	1,009	651	28	61.7%
Prairie Village Pd	67	38	3	52.2%	49	35	1	69.4%	52	32	1	59.6%
Roeland Park Pd	33	23	4	57.6%	41	23	3	48.8%	40	19	0	47.5%
Shawnee Pd	288	114	5	37.8%	308	172	12	51.9%	331	182	8	52.6%
Lenexa Pd***	170	88	11	45.3%	NR	NR	NR	NR	136	93	27	48.5%
Westwood Pd	3	2	0	66.7%	10	3	0	30.0%	8	3	0	37.5%
Gardner Pd	127	49	7	33.1%	135	70	4	48.9%	137	66	3	46.0%
Mission Hills Pd	3	2	0	66.7%	3	3	1	66.7%	2	2	0	100.0%
Spring Hill Pd	32	4	0	12.5%	27	15	1	51.9%	49	18	0	36.7%
Johnson County Park Pd	1	1	0	100.0%	2	1	0	50.0%	3	2	0	66.7%
Lake Quivira Pd	0	0	0	NA	1	1	0	100.0%	0	0	0	NA
County Total	2,443	1,608	156	59.4%	2,264	1,173	68	48.8%	2,734	1,404	79	48.5%

			2003 Incidents				2004 Incidents				2005 Incidents	Incidents
Reporting Agency	2003 Incidents	2003* Arrests	With Dual Arrests	Arrest Percent	2004 Incidents	2004* Arrests	With Dual Arrests	Arrest Percent	2005 Incidents	2005* Arrests	With Dual Arrests	Arrest Percent
<b>Kearney County</b>												
Sheriff	20	19	1	90.0%	11	7	0	63.6%	17	13	2	64.7%
<b>County Total</b>	20	19	1	90.0%	11	7	0	63.6%	17	13	2	64.7%
Kingman County												
Sheriff	4	3	0	75.0%	4	4	0	100.0%	11	8	1	63.6%
Kingman Pd	11	8	1	63.6%	16	13	2	68.8%	28	22	2	71.4%
<b>County Total</b>	15	11	1	66.7%	20	17	2	75.0%	39	30	3	69.2%
Kiowa County												
Sheriff	9	7	1	66.7%	8	6	1	62.5%	3	2	0	66.7%
<b>County Total</b>	9	7	1	66.7%	8	6	1	62.5%	3	2	0	66.7%
Labette County												
Sheriff	23	17	0	73.9%	17	9	0	52.9%	19	12	1	57.9%
Parsons Pd	147	68	4	43.5%	117	62	3	50.4%	125	62	1	48.8%
Oswego Pd	9	9	0	100.0%	11	10	0	90.9%	12	12	1	91.7%
Chetopa Pd	17	11	0	64.7%	21	19	0	90.5%	18			
13	0	72.2%										
Altamont Pd	0	0	0	NA	3	0	0	0.0%	4	3	0	75.0%
<b>County Total</b>	196	105	4	51.5%	169	100	3	57.4%	178	102	3	55.6%
Lane County												
Sheriff	5	4	0	80.0%	5	2	0	40.0%	5	3	0	60.0%
County Total	5	4	0	80.0%	5	2	0	40.0%	5	3	0	60.0%
Leavenworth County												
Sheriff	107	49	1	44.9%	100	46	8	38.0%	109	49	4	41.3%
Leavenworth Pd #	458	225	31	42.4%	467	266	41	48.2%	437	201	15	42.6%
Tonganoxie Pd	12	10	0	83.3%	17	10	1	52.9%	16	9	1	50.0%
Lansing Pd	36	24	2	61.1%	30	25	4	70.0%	50	36	5	62.0%
Basehor Pd	9	7	1	66.7%	13	9	1	61.5%	16	5	0	31.3%
<b>County Total</b>	622	315	35	45.0%	627	356	55	48.0%	628	300	25	43.8%
Lincoln County												
Sheriff	14	8	0	57.1%	19	13	1	63.2%	8	4	0	50.0%
County Total	14	8	0	57.1%	19	13	1	63.2%	8	4	0	50.0%
Linn County												
Sheriff	16	7	0	43.8%	11	10	0	90.9%	10	5	0	50.0%
Mound City Pd #	0	0	0	NA	1	1	0	100.0%	1	0	0	0.0%
Pleasanton Pd	10	9	0	90.0%	2	2	0	100.0%	12	10	1	75.0%
La Cygne Pd	4	3	0	75.0%	3	3	0	100.0%	2	2	1	50.0%
County Total	30	19	0	63.3%	17	16	0	94.1%	25	17	2	60.0%

						2003-2005						
Reporting Agency	2003 Incidents	2003* Arrests	2003 Incidents With Dual Arrests	Arrest Percent	2004 Incidents	2004* Arrests	2004 Incidents With Dual Arrests	Arrest Percent	2005 Incidents	2005* Arrests	2005 Incidents With Dual Arrests	Incidents Arrest Percent
Logan County												
Sheriff	2	2	1	50.0%	5	5	0	100.0%	1	0	0	0.0%
Oakley Pd	7	6	0	85.7%	6	5	0	83.3%	3	3	0	100.0%
County Total	9	8	1	77.8%	11	10	0	90.9%	4	3	0	75.0%
Lyon County												
Sheriff	16	0	0	0.0%	5	0	0	0.0%	3	1	0	33.3%
Emporia Pd	153	144	0	94.1%	143	105	0	73.4%	153	116	0	75.8%
Emporia State University Pd	2	2	0	100.0%	0	0	0	NA	2	2	1	50.0%
<b>County Total</b>	171	146	0	85.4%	148	105	0	70.9%	158	119	1	74.7%
McPherson County												
Sheriff	12	10	0	83.3%	14	10	1	64.3%	5	4	0	80.0%
Mc Pherson Pd	87	66	10	64.4%	100	64	3	61.0%	130	75	7	52.3%
Lindsborg Pd	17	14	2	70.6%	8	7	0	87.5%	4	3	0	75.0%
Galva Pd **	0	0	0	NA	0	0	0	NA	NR	NR	NR	NR
Moundridge Pd	2	1	0	50.0%	4	2	0	50.0%	9	7	0	77.8%
Marquette Pd #	0	0	0	NA	0	0	0	NA	1	1	0	100.0%
Inman Pd	0	0	0	NA	1	1	0	100.0%	0	0	0	NA
Canton Pd **	0	0	0	NA	1	1	0	100.0%	NR	NR	NR	NR
County Total	118	91	12	66.9%	128	85	4	63.3%	149	90	7	55.7%
Marion County												
Sheriff	16	6	1	31.3%	13	0	0	0.0%	13	5	0	38.5%
Hillsboro Pd	3	3	0	100.0%	1	0	0	0.0%	4	2	0	50.0%
Marion Pd	8	5	0	62.5%	12	4	0	33.3%	7	1	0	14.3%
Peabody Pd	4	2	0	50.0%	3	2	0	66.7%	3	2	0	66.7%
Florence Pd	1	0	0	0.0%	0	0	0	NA	3	4	1	100.0%
County Total	32	16	1	46.9%	29	6	0	20.7%	30	14	1	43.3%
Marshall County												
Sheriff	1	1	0	100.0%	1	0	0	0.0%	3	0	0	0.0%
Marysville Pd	5	1	0	20.0%	8	2	0	25.0%	5	1	0	20.0%
Blue Rapids Pd #	2	1	0	50.0%	3	3	0	100.0%	2	1	0	50.0%
Frankfort Pd #	0	0	0	NA	0	0	0	NA	0	0	0	NA
Waterville Pd **	1	0	0	0.0%	NR	NR	NR	NR	NR	NR	NR	NR
County Total	9	3	0	33.3%	12	5	0	41.7%	10	2	0	20.0%
Meade County												
Sheriff	9	8	1	77.8%	8	0	0	0.0%	3	1	0	33.3%
Meade Pd **	0	0	0	NA	3	3	0	100.0%	NR	NR	NR	NR
<b>County Total</b>	9	8	1	77.8%	11	3	0	27.3%	3	1	0	33.3%
Miami County												
Sheriff	58	29	0	50.0%	57	31	0	54.4%	77	35	2	42.9%
Paola Pd	42	22	3	45.2%	58	30	1	50.0%	52	22	2	38.5%
Osawatomie Pd #	33	22	0	66.7%	35	17	0	48.6%	46	21	0	45.7%
Louisburg Pd	28	0	0	0.0%	13	6	0	46.2%	7	5	0	71.4%
County Total	161	73	3	43.5%	163	84	1	50.9%	182	83	4	43.4%

Reporting Agency	2003 Incidents	2003* Arrests	2003 Incidents With Dual Arrests	Arrest Percent	2004 Incidents	2004* Arrests	2004 Incidents With Dual Arrests	Arrest Percent	2005 Incidents	2005* Arrests	2005 Incidents With Dual Arrests	Incidents Arrest Percent
Mitchell County												
Sheriff**	7	2	0	28.6%	1	0	0	0.0%	NR	NR	NR	NR
Beloit Pd	11	5	0	45.5%	18	16	2	77.8%	10	9	1	80.0%
County Total	18	7	0	38.9%	19	16	2	73.7%	10	9	1	80.0%
<b>Montgomery County</b>												
Sheriff**	9	6	0	66.7%	13	9	2	53.8%	NR	NR	NR	NR
Coffeyville Pd	94	53	8	47.9%	71	52	4	67.6%	79	55	6	62.0%
Independence Pd	79	68	9	74.7%	67	47	6	61.2%	63	48	7	65.1%
Cherryvale Pd	6	4	1	50.0%	8	7	0	87.5%	11	11	2	81.8%
Caney Pd #	1	2	1	100.0%	4	3	1	50.0%	4	3	0	75.0%
<b>County Total</b>	189	133	19	60.3%	163	118	13	64.4%	157	117	15	65.0%
<b>Morris County</b>												
Sheriff	2	0	0	0.0%	2	0	0	0.0%	5	0	0	0.0%
Council Grove Pd	2	0	0	0.0%	10	0	0	0.0%	5	0	0	0.0%
<b>County Total</b>	4	0	0	0.0%	12	0	0	0.0%	10	0	0	0.0%
<b>Morton County</b>												
Sheriff	9	7	0	77.8%	8	6	0	75.0%	13	15	2	100.0%
Elkhart Pd	5	5	0	100.0%	8	8	1	87.5%	15	11	2	60.0%
Rolla Pd	3	2	0	66.7%	0	0	0	NA	0	0	0	NA
County Total	17	14	0	82.4%	16	14	1	81.3%	28	26	4	78.6%
Nemaha County												
Sheriff	5	2	0	40.0%	4	4	0	100.0%	11	6	0	54.5%
Sabetha Pd	3	3	0	100.0%	8	6	1	62.5%	9	6	0	66.7%
Seneca Pd	7	3	0	42.9%	4	0	0	0.0%	4	2	0	50.0%
County Total	15	8	0	53.3%	16	10	1	56.3%	24	14	0	58.3%
Neosho County												
Sheriff	18	12	2	55.6%	33	18	4	42.4%	18	11	0	61.1%
Chanute Pd	90	31	3	31.1%	44	25	3	50.0%	26	17	2	57.7%
Erie Pd	5	4	1	60.0%	2	2	0	100.0%	2	2	0	100.0%
County Total	113	47	6	36.3%	79	45	7	48.1%	46	30	2	60.9%
Ness County	N.D.	N.D.	) ID	ND	ND	) III	N.D.	ND	ND	ND	ND	ND
Sheriff**	NR	NR	NR	NR	NR	NR	NR	NR	NR	NR	NR	NR ND
County Total	NR	NR	NR	NR	NR	NR	NR	NR	NR	NR	NR	NR
Norton County	ND	ND	ND	ND	ND	ND	ND	ND	1	0	0	0.00/
Sheriff	NR	NR	NR	NR	NR	NR	NR	NR	1	0	0	0.0%
Norton Pd	7	6	0	85.7%	5 •	3	0	60.0%	3	2	0	66.7%
County Total	7	6	0	85.7%	5	3	0	60.0%	4	2	0	50.0%

	2003	2003*	2003 Incidents With Dual	Arrest	2004	2004*	2004 Incidents With Dual	Arrest	2005	2005*	2005 Incidents With Dual	Incidents Arrest
Reporting Agency	Incidents	Arrests	Arrests	Percent	Incidents	Arrests	Arrests	Percent	Incidents	Arrests	Arrests	Percent
Osage County												
Sheriff #	44	37	6	70.5%	38	35	5	78.9%	42	33	4	69.0%
Osage City Pd	8	7	1	75.0%	4	1	0	25.0%	13	9	0	69.2%
Burlingame Pd	3	0	0	0.0%	1	1	0	100.0%	1	0	0	0.0%
Carbondale Pd	10	8	1	70.0%	18	15	4	61.1%	8	8	2	75.0%
Lyndon Pd	2	2	0	100.0%	4	1	0	25.0%	0	0	0	NA
Overbrook Pd	1	1	0	100.0%	4	3	0	75.0%	5	4	1	60.0%
Scranton Marshall #	0	0	0	NA	2	1	0	50.0%	3	2	0	66.7%
Melvern Pd	0	0	0	NA	0	0	0	NA	0	0	0	NA
County Total	68	55	8	69.1%	71	57	9	67.6%	72	56	7	68.1%
Osborne County						_			_			
Sheriff	8	1	0	12.5%	11	5	0	45.5%	5	2	0	40.0%
County Total	8	1	0	12.5%	11	5	0	45.5%	5	2	0	40.0%
Ottawa County												
Sheriff	11	5	1	36.4%	1	1	0	100.0%	5	3	0	60.0%
Minneapolis Pd	0	0	0	NA	3	4	1	100.0%	2	1	0	50.0%
County Total	11	5	1	36.4%	4	5	1	100.0%	7	4	0	57.1%
<b>Pawnee County</b>												
Sheriff	8	3	0	37.5%	12	10	0	83.3%	9	8	1	77.8%
Larned Pd	47	36	5	66.0%	36	35	6	80.6%	51	44	6	74.5%
County Total	55	39	5	61.8%	48	45	6	81.3%	60	52	7	75.0%
<b>Phillips County</b>												
Sheriff	NR	NR	NR	NR	6	3	0	50.0%	18	19	3	88.9%
County Total	NR	NR	NR	NR	6	3	0	50.0%	18	19	3	88.9%
<b>Pottawatomie County</b>												
Sheriff	62	30	2	45.2%	74	50	7	58.1%	96	54	3	53.1%
St. Mary's Pd	17	7	1	35.3%	6	1	0	16.7%	1	1	0	100.0%
Wamego Pd	9	4	0	44.4%	6	4	2	33.3%	11	9	1	72.7%
St. George Pd	2	1	0	50.0%	1	0	0	0.0%	1	0	0	0.0%
County Total	90	42	3	43.3%	87	55	9	52.9%	109	64	4	55.0%
<b>Pratt County</b>												
Sheriff	10	7	1	60.0%	8	8	3	62.5%	7	4	0	57.1%
Pratt Pd	68	46	4	61.8%	23	19	5	60.9%	37	26	2	64.9%
County Total	78	53	5	61.5%	31	27	8	61.3%	44	30	2	63.6%
<b>Rawlins County</b>												
Sheriff	0	0	0	NA	0	0	0	NA	1	0	0	0.0%
Atwood Pd	8	9	1	100.0%	6	4	0	66.7%	8	5	0	62.5%
County Total	8	9	1	100.0%	6	4	0	66.7%	9	5	0	55.6%

			2003 Incidents		2000 2000		2004 Incidents				2005 Incidents	Incidents
Reporting Agency	2003 Incidents	2003* Arrests	With Dual Arrests	Arrest Percent	2004 Incidents	2004* Arrests	With Dual Arrests	Arrest Percent	2005 Incidents	2005* Arrests	With Dual Arrests	Arrest Percent
Reno County												
Sheriff	44	33	0	75.0%	53	38	0	71.7%	46	29	0	63.0%
Hutchinson Pd	355	186	0	52.4%	432	176	0	40.7%	402	176	0	43.8%
South Hutchinson Pd	34	33	9	70.6%	21	15	2	61.9%	14	10	2	57.1%
Haven Pd	4	5	1	100.0%	6	7	2	83.3%	3	3	1	66.7%
Nickerson Pd	5	7	2	100.0%	6	8	2	100.0%	7	7	0	100.0%
Buhler Pd	1	1	0	100.0%	2	2	0	100.0%	6	4	0	66.7%
<b>County Total</b>	443	265	12	57.1%	520	246	6	46.2%	478	229	3	47.3%
Republic County												
Sheriff	4	4	0	100.0%	3	2	0	66.7%	9	9	1	88.9%
Belleville Pd	2	0	0	0.0%	3	2	0	66.7%	4	4	0	100.0%
<b>County Total</b>	6	4	0	66.7%	6	4	0	66.7%	13	13	1	92.3%
Rice County												
Sheriff	15	6	0	40.0%	9	7	1	66.7%	9	9	3	66.7%
Lyons Pd	15	14	2	80.0%	19	16	0	84.2%	22	9	0	40.9%
Sterling Pd	5	1	0	20.0%	5	3	0	60.0%	9	2	0	22.2%
Little River Pd	2	2	0	100.0%	0	0	0	NA	3	1	0	33.3%
Chase Pd	0	0	0	NA	1	0	0	0.0%	0	0	0	NA
<b>County Total</b>	37	23	2	56.8%	34	26	1	73.5%	43	21	3	41.9%
Riley County												
Riley County Pd	409	192	0	46.9%	323	138	0	42.7%	490	202	8	39.6%
Kansas State University Pd	2	2	0	100.0%	0	0	0	NA	1	0	0	0.0%
<b>County Total</b>	411	194	0	47.2%	323	138	0	42.7%	491	202	8	39.5%
<b>Rooks County</b>												
Sheriff	2	1	0	50.0%	3	2	0	66.7%	3	1	0	33.3%
Plainville Pd	2	1	0	50.0%	5	0	0	0.0%	3	1	0	33.3%
Stockton Pd	0	0	0	NA	4	4	1	75.0%	3	3	0	100.0%
County Total	4	2	0	50.0%	12	6	1	41.7%	9	5	0	55.6%
Rush County												
Sheriff	5	2	0	40.0%	1	0	0	0.0%	7	5	0	71.4%
LaCrosse Pd #	4	2	0	50.0%	0	0	0	NA	1	0	0	0.0%
County Total	9	4	0	44.4%	1	0	0	0.0%	8	5	0	62.5%
Russell County												
Sheriff	9	4	0	44.4%	5	3	0	60.0%	7	8	2	85.7%
Russell Pd	31	21	0	67.7%	18	11	1	55.6%	23	16	3	56.5%
<b>County Total</b>	40	25	0	62.5%	23	14	1	56.5%	30	24	5	63.3%
Saline County												
Sheriff	25	28	4	96.0%	25	22	2	80.0%	29	30	4	89.7%
Salina Pd	368	327	35	79.3%	382	354	45	80.9%	413	398	48	84.7%
<b>County Total</b>	393	355	39	80.4%	407	376	47	80.8%	442	428	52	85.1%

			2003 Incidents		2000 2000		2004 Incidents				2005 Incidents	Incidents
Reporting Agency	2003 Incidents	2003* Arrests	With Dual Arrests	Arrest Percent	2004 Incidents	2004* Arrests	With Dual Arrests	Arrest Percent	2005 Incidents	2005* Arrests	With Dual Arrests	Arrest Percent
Scott County												
Sheriff	3	1	0	33.3%	3	2	0	66.7%	6	2	0	33.3%
Scott City Pd	15	8	0	53.3%	26	6	0	23.1%	28	17	0	60.7%
County Total	18	9	0	50.0%	29	8	0	27.6%	34	19	0	55.9%
Sedgwick County												
Sheriff #	222	120	16	46.8%	75	37	4	44.0%	257	100	11	34.6%
Derby Pd	78	68	8	76.9%	72	76	13	87.5%	78	74	6	87.2%
Haysville Pd	43	29	1	65.1%	56	52	3	87.5%	64	58	9	76.6%
Wichita Pd	5,689	2,749	28	47.8%	6,305	3,197	26	50.3%	6,159	3,002	17	48.5%
Valley Center Pd	14	5	1	28.6%	29	22	5	58.6%	21	9	0	42.9%
Wichita State Univ Pd	0	0	0	NA	0	0	0	NA	3	1	0	33.3%
Colwich Pd	3	0	0	0.0%	NR	NR	NR	NR	0	0	0	NA
Cheney Pd	3	0	0	0.0%	7	2	0	28.6%	4	2	0	50.0%
Clearwater Pd	2	3	1	100.0%	5	3	0	60.0%	4	3	0	75.0%
Goddard Pd	0	0	0	NA	6	3	0	50.0%	9	4	0	44.4%
Garden Plain Pd	0	0	0	NA	0	0	0	NA	1	1	0	100.0%
Maize Pd	3	1	0	33.3%	13	6	0	46.2%	6	5	1	66.7%
Park City Pd	7	2	0	28.6%	12	12	0	100.0%	30	18	1	56.7%
Bel Aire Pd	5	2	0	40.0%	11	10	1	81.8%	7	5	0	71.4%
Andale Pd	0	0	0	NA	1	0	0	0.0%	0	0	0	NA
Kechi Pd	0	0	0	NA	2	0	0	0.0%	2	1	0	50.0%
County Total	6,069	2,979	55	48.2%	6,594	3,420	52	51.1%	6,645	3,283	45	48.7%
Seward County												
Sheriff	16	9	0	56.3%	12	9	0	75.0%	13	9	1	61.5%
Liberal Pd	220	182	19	74.1%	202	152	11	69.8%	182	140	11	70.9%
County Total	236	191	19	72.9%	214	161	11	70.1%	195	149	12	70.3%
<b>Shawnee County</b>												
Sheriff	208	92	0	44.2%	181	94	2	53.0%	196	82	4	39.8%
Topeka Pd***	1,279	308	34	21.4%	NR	NR	NR	NR	2,150	591	45	25.4%
Rossville Pd	2	1	0	50.0%	0	0	0	NA	1	1	0	100.0%
Silver Lake **	NR	NR	NR	NR	NR	NR	NR	NR	NR	NR	NR	NR
Washburn University	NR	NR	NR	NR	NR	NR	NR	NR	5	0	0	0.0%
Topeka USD 501	NR	NR	NR	NR	NR	NR	NR	NR	1	1	0	100.0%
County Total	1,489	401	34	24.6%	181	94	2	53.0%	2,353	675	49	26.6%
Sheridan County												
Sheriff	0	0	0	NA	0	0	0	NA	0	0	0	NA
Hoxie Pd	1	0	0	0.0%	0	0	0	NA	0	0	0	NA
County Total	1	0	0	0.0%	0	0	0	NA	0	0	0	NA
Sherman County												
Sheriff	6	6	0	100.0%	43	2	0	4.7%	8	5	0	62.5%
Goodland Pd	26	19	2	65.4%	17	18	2	94.1%	18	20	4	88.9%
County Total	32	25	2	71.9%	60	20	2	30.0%	26	25	4	80.8%
			-	. 200 / 0	• • • • • • • • • • • • • • • • • • • •		_	- 0.0 / 3			•	/•

			2003 Incidents				2004 Incidents				2005 Incidents	Incidents
Reporting Agency	2003 Incidents	2003* Arrests	With Dual Arrests	Arrest Percent	2004 Incidents	2004* Arrests	With Dual Arrests	Arrest Percent	2005 Incidents	2005* Arrests	With Dual Arrests	Arrest Percent
Smith County												
Sheriff	0	0	0	NA	0	0	0	NA	1	0	0	0.0%
Smith Center Pd **	6	6	0	100.0%	1	0	0	0.0%	NR	NR	NR	NR
County Total	6	6	0	100.0%	1	0	0	0.0%	1	0	0	0.0%
Stafford County												
Sheriff	4	1	0	25.0%	3	1	0	33.3%	6	4	0	66.7%
Stafford Pd	3	1	0	33.3%	4	4	0	100.0%	8	4	0	50.0%
St. John Pd	1	0	0	0.0%	3	2	0	66.7%	3	1	0	33.3%
Macksville Pd	1	1	0	100.0%	2	1	0	50.0%	0	0	0	NA
County Total	9	3	0	33.3%	12	8	0	66.7%	17	9	0	52.9%
Stanton County												
Sheriff	2	2	0	100.0%	3	3	0	100.0%	9	3	0	33.3%
County Total	2	2	0	100.0%	3	3	0	100.0%	9	3	0	33.3%
<b>Stevens County</b>												
Sheriff	7	1	0	14.3%	12	2	0	16.7%	15	6	0	40.0%
Hugoton Pd	13	10	0	76.9%	23	20	1	82.6%	11	9	0	81.8%
County Total	20	11	0	55.0%	35	22	1	60.0%	26	15	0	57.7%
<b>Sumner County</b>												
Sheriff	16	12	1	68.8%	21	10	1	42.9%	19	13	0	68.4%
Wellington Pd	80	47	3	55.0%	83	56	11	54.2%	82	40	4	43.9%
Belle Plaine Pd	0	0	0	NA	9	9	1	88.9%	10	6	0	60.0%
Mulvane Pd	16	14	1	81.3%	15	11	0	73.3%	18	17	3	77.8%
Caldwell Pd	0	0	0	NA	0	0	0	NA	4	1	0	25.0%
Conway Springs Pd	2	0	0	0.0%	3	2	0	66.7%	3	3	1	66.7%
Oxford Pd	NR <b>114</b>	NR <b>73</b>	NR 5	NR <b>59.6%</b>	2 <b>133</b>	0 <b>88</b>	0 <b>13</b>	0.0% <b>56.4%</b>	1 <b>137</b>	0 <b>80</b>	0 <b>8</b>	0.0%
County Total	114	13	3	59.0%	155	00	13	50.4%	137	ou	o	52.6%
Thomas County												
Sheriff #	13	11	2	69.2%	9	4	1	33.3%	6	7	1	100.0%
Colby Pd #	63	55	11	69.8%	34	23	1	64.7%	53	46	10	67.9%
County Total	76	66	13	69.7%	43	27	2	58.1%	59	53	11	71.2%
Trego County												
Sheriff	5	1	0	20.0%	0	0	0	NA	1	0	0	0.0%
Wakeeney Pd	3	4	1	100.0%	3	3	0	100.0%	3	2	0	66.7%
County Total	8	5	1	50.0%	3	3	0	100.0%	4	2	0	50.0%
Wabaunsee County												
Sheriff	15	10	0	66.7%	17	14	0	82.4%	23	15	2	56.5%
Alma Pd #	0	0	0	NA	1	0	0	0.0%	2	1	0	50.0%
Eskridge Pd	1	1	0	100.0%	0	0	0	NA	4	3	1	50.0%
County Total	16	11	0	68.8%	18	14	0	77.8%	29	19	3	55.2%

			2003 Incidents		2003-2003		2004 Incidents				2005 Incidents	Incidents
Reporting Agency	2003 Incidents	2003* Arrests	With Dual Arrests	Arrest Percent	2004 Incidents	2004* Arrests	With Dual Arrests	Arrest Percent	2005 Incidents	2005* Arrests	With Dual Arrests	Arrest Percent
Wallace County												
Sheriff	1	1	0	100.0%	2	2	0	100.0%	3	5	2	100.0%
County Total	1	1	0	100.0%	2	2	0	100.0%	3	5	2	100.0%
Washington County												
Sheriff	7	4	0	57.1%	4	4	0	100.0%	5	5	1	80.0%
County Total	7	4	0	57.1%	4	4	0	100.0%	5	5	1	80.0%
Wichita County												
Sheriff	9	6	1	55.6%	5	5	1	80.0%	13	14	1	100.0%
County Total	9	6	1	55.6%	5	5	1	80.0%	13	14	1	100.0%
Wilson County												
Sheriff	3	2	0	66.7%	NR	NR	NR	NR	6	6	1	83.3%
Fredonia Pd	7	4	0	57.1%	1	0	0	0.0%	8	7	1	75.0%
Neodesha Pd	17	15	3	70.6%	12	8	0	66.7%	27	23	1	81.5%
County Total	27	21	3	66.7%	13	8	0	61.5%	41	36	3	80.5%
Woodson County												
Sheriff	8	5	0	62.5%	9	5	0	55.6%	5	4	1	60.0%
Yates Center Pd	3	3	0	100.0%	2	2	0	100.0%	4	3	1	50.0%
County Total	11	8	0	72.7%	11	7	0	63.6%	9	7	2	55.6%
Wyandotte County												
Sheriff	1	0	0	0.0%	8	2	0	25.0%	11	2	0	18.2%
Bonner Springs Pd	67	24	0	35.8%	73	31	2	39.7%	86	38	3	40.7%
Kansas City Pd***	523	197	11	35.6%	738	298	34	35.8%	1,575	620	80	34.3%
Edwardsville Pd	17	8	1	41.2%	22	9	0	40.9%	32	21	1	62.5%
Kansas University Med Ctr Po	i 6	2	0	33.3%	8	5	0	62.5%	7	3	0	42.9%
Wyandotte Co Park Rangers	0	0	0	NA	1	0	0	0.0%	0	0	0	NA
County Total	614	231	12	35.7%	850	345	36	36.4%	1,711	684	84	35.1%
State Agencies												
Kansas Bureau of Investigatio	n 0	0	0	NA	0	0	0	NA	0	0	0	NA
Kansas Wildlife and Parks	4	4	0	100.0%	2	1	0	50.0%	5	5	1	80.0%
Kansas Highway Patrol	14	17	4	92.9%	11	9	3	54.5%	30	27	4	76.7%
Pottawatomie Tribal	NR	NR	NR	NR	4	5	1	100.0%	8	9	2	87.5%
Kickapoo Tribal #	NR	NR	NR	NR	1	0	0	0.0%	2	2	0	100.0%
<b>Total State Agencies</b>	18	21	4	94.4%	18	15	4	61.1%	45	43	7	80.0%
State Total	18,884	10,638	779	52.2%	17,591	10,246	742	54.0%	21,777	11,467	790	49.0%

<sup>\*</sup>Number of Arrests for these years may not be directly related to the number of Reported Domestic Violence Incidents due to the manner in which the Arrests were counted.

<sup>\*\*</sup>No reports received from this agency for 2005

<sup>\*\*\*</sup>This data was submitted by summary sheet for 2005.

<sup>#</sup> Did not submit complete data for '2005'

#### Domestic Violence Victim Characteristics\* 2005

Pel									Percent			
Sex	c of Victin	n		Race	of Vict	im						Of
Age	Female	Male	Unknown	Total	White	Black	Indian	Asian	Other	Unknown	Total	Total
								_		_		
Under 10	156	146	0	302	238	55	4	3	0	2	302	1.7%
10-14	138	82	0	220	183	33	0	3	0	1	220	1.3%
15-19	1,387	370	0	1,757	1,414	327	4	9	0	3	1,757	10.0%
20-24	2,871	910	0	3,781	3,017	705	35	21	0	3	3,781	21.6%
25-29	2,101	860	0	2,961	2,393	529	25	13	0	1	2,961	16.9%
30-34	1,552	580	0	2,132	1,734	354	20	23	0	1	2,132	12.2%
35-39	1,379	553	0	1,932	1,627	269	18	18	0	0	1,932	11.0%
40-44	1,198	583	0	1,781	1,463	279	25	9	0	5	1,781	10.2%
45-49	785	437	0	1,222	966	230	14	11	0	1	1,222	7.0%
50-54	380	256	0	636	521	105	2	6	0	2	636	3.6%
55-59	188	110	0	298	253	37	6	2	0	0	298	1.7%
60-64	75	77	0	152	124	24	1	3	0	0	152	0.9%
65-69	37	36	0	73	67	6	0	0	0	0	73	0.4%
70-74	47	31	0	78	66	11	0	1	0	0	78	0.4%
75 Plus	44	39	0	83	68	14	0	0	0	1	83	0.5%
Unknown	22	59	9	90	69	6	0	0	0	15	90	0.5%
											I	
Total	12,360	5,129	9	17,498	14,203	2,984	154	122	0	35	17,498	100.0%

# Domestic Violence Offender Characteristics\* 2005

												Percent
Sex	of Offend	der		Race	of Offen	der						Of
Age	Female	Male	Unknown	Total	White	Black	Indian	Asian	Other	Unknown	Total	Total
Under 10	0	5	0	5	2	3	0	0	0	0	5	0.0%
10-14	26	38	0	64	57	7	0	0	0	0	64	0.4%
15-19	469	833	0	1,302	984	297	12	7	0	2	1,302	8.0%
20-24	970	2,470	1	3,441	2,543	847	28	19	0	4	3,441	21.0%
25-29	767	2,347	0	3,114	2,337	719	33	25	0	0	3,114	19.0%
30-34	531	1,704	1	2,236	1,755	445	13	21	0	2	2,236	13.7%
35-39	529	1,540	0	2,069	1,608	413	22	21	0	5	2,069	12.7%
40-44	434	1,350	0	1,784	1,369	385	19	10	0	1	1,784	10.9%
45-49	250	935	0	1,185	907	261	4	12	0	1	1,185	7.2%
50-54	111	480	0	591	438	145	4	4	0	0	591	3.6%
55-59	62	199	0	261	209	49	1	1	0	1	261	1.6%
60-64	16	80	0	96	74	21	0	0	0	1	96	0.6%
65-69	9	31	0	40	32	8	0	0	0	0	40	0.2%
70-74	10	15	0	25	21	4	0	0	0	0	25	0.2%
75 Plus	8	25	0	33	29	4	0	0	0	0	33	0.2%
Unknown	17	72	14	103	48	29	0	1	0	25	103	0.6%
Total	4,209	12,124	16	• 16,349	• 12,413	3,637	7 136	121	0	42	16,349	100.0%

<sup>\*</sup>Agencies that submitted summary sheets did not fill out characteristic sheets.



# Domestic Violence Relationship of Victim to Offender 2005

Palatian akint	0005	Percent
Relationship*	2005	Of Total
Spouse	5,037	20.00%
Common-Law Spouse	912	3.62%
Parent	1,182	4.69%
Child	812	3.22%
Sibling	966	3.84%
Grandparent	43	0.17%
Grandchild	32	0.13%
In-law	158	0.63%
Stepparent	154	0.61%
Stepchild	190	0.75%
Step-sibling	21	0.08%
Other Family Member	366	1.45%
Acquaintance	752	2.99%
Friend	263	1.04%
Neighbor	18	0.07%
Babysittee	1	0.00%
Boyfriend / Girlfriend**	9,455	37.54%
Child of Boyfriend / Girlfriend	73	0.29%
Homosexual Relationship	190	0.75%
Ex-spouse	1,063	4.22%
Employer / Employee	3	0.01%
Otherwise Known	468	1.86%
Victim was Suspect	2,372	9.42%
Relationship Unknown	455	1.81%
Stranger	199	0.79%
Total	25,185	100.0%

<sup>\*</sup>Relationship of victims to offenders are counted for each victim ot each offender in an incident, and this category does not include Assault / Battery on Law Enforcement Officers.

<sup>\*\*</sup>includes former boyfriend/girlfriend



#### Domestic Violence Location of Incident 2005

Location	2005	Percent Of Total
Parking Lot / Garage	732	3.8%
Street	1,006	5.2%
Alley	40	0.2%
Highway	76	0.4%
Rural Road	61	0.3%
Vacant City Lot	5	0.0%
Abandoned Structure	4	0.0%
Single Residence	11,654	60.6%
Multiple Residence	4,322	22.5%
Nursing Care / Facility	20	0.1%
Dormitory / Sorority / Fraternity	8	0.0%
College / University / Proprietary School	15	0.1%
All Other Schools	29	0.2%
Church / Synagogue / Temple	9	0.0%
Government / Public Building	45	0.2%
Jail/Prison	19	0.1%
Hospital	39	0.2%
Pharmacy / Doctor Office	14	0.1%
Bank / Savings Loan	3	0.0%
Bank Teller Machine	5	0.0%
Commercial / Office Building	61	0.3%
Service / Gas Station	54	0.3%
Convenience Store	35	0.2%
Department / Discount Store	37	0.2%
Grocery / Supermarket	18	0.1%
Speciality Store	58	0.3%
Mall Commons	9	0.0%
Tavern / Bar / Liquor	128	0.7%
Restaurant	77	0.4%
Hotel / Motel / Inn	177	0.9%
Air / Bus / Terminal	5	0.0%
Storage / Warehouse	6	0.0%
Park Buildings / Shelters	8	0.0%
Open Area	57	0.3%
Lake / Waterway / River	6	0.0%
Construction Site	3	0.0%
Vehicle*	224	1.2%
Other	152	0.8%
Casino	1	0.0%

<sup>\*</sup> premise for vehicle was disolved June 05

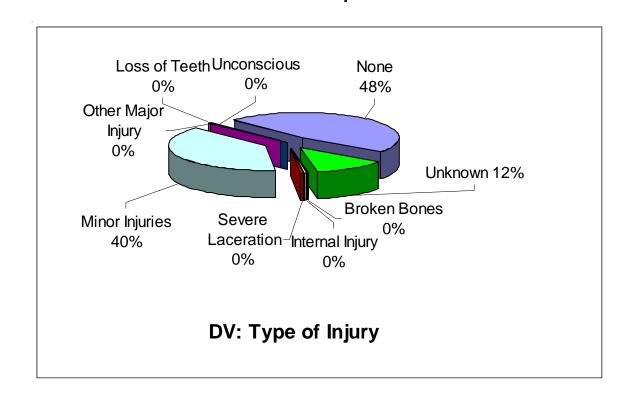
#### Domestic Violence Weapon Used 2005

		Percent
Type of Weapon	2005	Of Total
Firearm	35	0.18%
Handgun	110	0.57%
Rifle	23	0.12%
Shotgun	33	0.17%
Knife /Cutting Instrument	444	2.31%
Blunt Object	220	1.14%
Motorvehicle	114	0.59%
Personal Weapon (Hands, Fist, Feet)	13,087	68.08%
Poison	1	0.01%
Explosive	0	0.00%
Fire / Incidendiary Device	10	0.05%
Drugs / Narcotics	4	0.02%
Asphyxiation	8	0.04%
Other Weapons	1,055	5.49%
None	1,124	5.85%
Unknown*	2,954	15.37%
Total	19,222	100.0%
*Topeka reports 2075 unknown		

Domestic Violence Type of Injury 2005\*

Type of Injury	Number	Percent Of Total
Broken Bones	52	0.3%
Possible Internal Injury	57	0.3%
Severe Laceration	84	0.5%
Apparent Minor Injuries	7,037	38.8%
Other Major Injury	64	0.4%
Loss of Teeth	7	0.0%
Unconsciousness	22	0.1%
None	8,565	47.2%
Unknown	2,240	12.4%
Total	18,128	100.0%

<sup>\*</sup> not all summary agencies reported this data



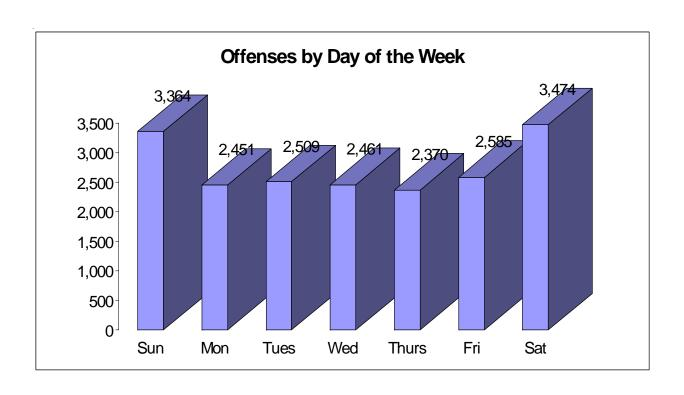
# Domestic Violence Offender Suspected of Using Alcohol, Drugs or Computer 2005\*

Type of Usage	Number	Percent Of Total
Alcohol	4,972	27.7%
Drugs / Narcotics	1,051	5.9%
Computer	3	0.0%
Not Applicable	10,724	59.8%
Unknown	1,175	6.6%
Total	17,925	100.0%

<sup>\*</sup> not all summary agencies provided this data

#### Domestic Violence Day of Offense 2005

Day	2005	Percent Of Total
Sunday	3,364	17.5%
Monday	2,451	12.8%
Tuesday	2,509	13.1%
Wednesday	2,461	12.8%
Thursday	2,370	12.3%
Friday	2,585	13.4%
Saturday	3,474	18.1%
Unknown	8	0.0%
Total	19,222	100.0%

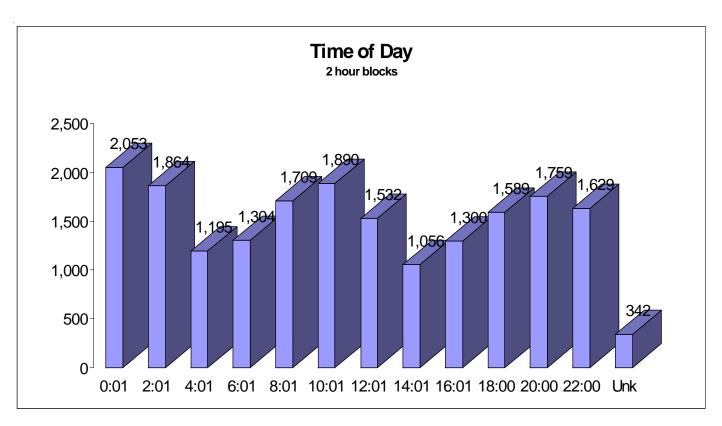




#### Domestic Violence Time of Day 2005

Time	2005 Incidents	Percent Of Total
12:01AM - 2:00AM	2,053	10.7%
2:01AM - 4:00AM	1,864	9.7%
4:01AM - 6:00AM	1,195	6.2%
6:01AM - 8:00AM	1,304	6.8%
8:01AM - 10:00AM	1,709	8.9%
10:01AM - 12:00PM	1,890	9.8%
12:01PM - 2:00PM	1,532	8.0%
2:01PM - 4:00PM	1,056	5.5%
4:01PM - 6:00PM	1,300	6.8%
6:01PM - 8:00PM	1,589	8.3%
8:01PM - 10:00PM	1,759	9.2%
10:01PM - 12:00AM	1,629	8.5%
Unknown*	342	1.8%
Total	19,222	100.0%

<sup>\*</sup>Topeka reports 337 unknown



#### Domestic Violence Statute Violations\* 2005

Statute	Description of Statute	2005
08-1566	Reckless driving	2
08-1567	Driving under influence of alcohol or drugs	6
08-1599	Transporting an open container	1
21-3401	Murder in the first degree	20
21-3402	Murder in the second degree	1
21-3403	Voluntary manslaughter	0
21-3404	Involuntary manslaughter	0
21-3408	Assault	300
21-3409	Assault on a law enforcement officer	19
21-3410	Aggravated assault	593
21-3411	Aggravated assault on law enforcement officer	10
21-3412	Battery	6,733
21-3412aa1	Domestic battery; by family member to family member	4,615
21-3412aa2	Domestic battery; physical contact by family member in rude manner	1,441
21-3413	Battery against criminal justice officer	54
21-3413a1	Battery against a law enforcement officer	28
21-3414	Aggravated battery	654
21-3414a1A	Aggravated battery; Intentional, great bodily harm	26
21-3414a1B	Aggravated battery; Intentional, bodily harm	32
21-3414a1C	Aggravated battery; Intentional, physical contact	18
21-3414a2A	Aggravated battery; Reckless, great bodily harm	6
21-3414a2B	Aggravated battery; Reckless, bodily harm	12
21-3415	Aggravated battery on LEO	1
21-3419	Terroristic threat	1,335
21-3420	Kidnapping	47
21-3421	Aggravated kidnapping	15
21-3422	Interference with parental custody	6
21-3424	Criminal restraint	306
21-3426	Robbery	10
21-3427	Aggravated robbery	6
21-3437a1	Mistreatment of a dependent adult; Physical	2
21-3438	Stalking	72
21-3502	Rape	58
21-3502a1	Rape; Sexual intercourse with a person who does not consent; Force	28
21-3502a2	Rape; Sexual intercourse with a child <14 yoa	7
21-3502a4	Rape; Knowing misrepresentation of intercourse as legal requirement	0
21-3503	Indecent liberties with child	8
21-3504	Aggravated indecent liberties with a child	13
21-3504a3	Aggravated indecent liberties w/child; <14 yoa; Lewd fondling/touching	9
21-3505	Criminal sodomy	2
21-3506	Aggravated criminal sodomy	8
21-3506a1	Aggravated criminal sodomy; Sodomy with a child <14 yoa	0
21-3507	Adultery	0
21-3511	Aggravated indecent solicitation of a child	0
21-3511a	Agg ind solicitation of child; <14 yoa to commit/submit to sex act	1
21-3517	Sexual battery	12
21-3518	Aggravated sexual battery	4
21-3608	Endangering a child; Involves child <18 yoa	72
21-3609	Abuse of a child; <18 yoa; Intent torture/cruel beating/inhuman punish	40
21-3610	Furnishing alcohol to a minor	0

<sup>\*</sup>There are instances where multiple statutes are listed as one domestic incident.

#### Domestic Violence Statute Violations\* 2005

Statute	Description of Statute	2005
21-3701	Theft	232
21-3701a4	Possession of stolen property; value over \$500	0
21-3701b1	Theft >\$25,000	0
21-3701b2	Theft >\$500 <\$25,000	5
21-3701b3	Theft; Loss of <\$500	19
21-3701b4	Theft <\$500; Convicted 2 or more times in 5 yrs	35
21-3705	Criminal deprivation of property	23
21-3705b	Criminal deprivation of a motor vehicle	9
21-3710	Forgery	2
21-3711	Making a false writing	1
21-3715	Burglary	19
21-3715a	Burglary; Building used as a dwelling	11
21-3715b	Burglary; Building not used as a dwelling	2
21-3716	Aggravated burglary	68
21-3718	Arson	11
21-3719	Aggravated arson	7
21-3720	Criminal damage to property	1,936
21-3720b2	Criminal damage to property >\$500 <\$25,000	38
21-3720b3	Criminal damage to property <\$500	234
21-3721	Criminal trespass	185
21-3729	Criminal use of a financial card	0
21-3808	Obstructing legal process or official duty	53
21-3824	False impersonation	1
21-3826	Traffic in contraband into a correctional institution	0
21-3832	Intimidation of a witness or victim	21
21-3833	Aggravated intimidation of a witness or victim	5
21-3839	Harassment by telefacsimile communication	0
21-3843	Violation of a protective order	669
21-3843a1	Violation of protective order issued from abuse	7
21-4101	Disorderly conduct	692
21-4113	Harassment by telephone	400
21-4201	Criminal use of weapons	13
21-4201a1	Criminal use of weapons; switchblade/knuckles/etc	2
21-4201a2	Criminal use of weapons; Dagger/dirk/blackjack/knife	1
21-4201a4	Criminal use of weapons; Carrying firearm concealed	1
21-4201a7	Criminal use of weapons; Shotgun w/barrel <18" or auto weapon	0
21-4202	Aggravated weapons violation	2
21-4204	Criminal possession of a firearm	6
21-4204a2	Criminal possession of firearm with felony conv or cont substances	2
21-4204a3	Criminal possession firearm w/felony conviction w/in 5 years	3
21-4205	Defacing identification marks of firearm	0
21-4217	Unlawful discharge of firearms	6
21-4219b	Criminal discharge of firearm at occupied dwelling or vehicle	3
21-4301	Promoting obscenity	0
22-4904	Failure to register; Offender Registration Act	0

Total 21,357

<sup>\*</sup>There are instances where multiple statutes are listed as one domestic incident.

# Protection from Abuse Act

#### K.S.A. 60-3101 through 60-3111

The Kansas Legislature created the Protection from Abuse Act (PFA) in 1979. According to the statute, "this act shall be liberally construed to promote the protection of victims of domestic violence from bodily injury or threats of bodily injury and to facilitate access to judicial protection for the victims, whether represented by counsel or proceeding pro se."

A protection order is a court order for the purpose of preventing further violent or threatening behavior. The PFA instructs a specific individual to refrain from having contact with another individual. Any district court shall have jurisdiction over the proceedings in obtaining an order. A person who is seeking relief under this act may obtain a petition from the clerk of the district court or from a domestic violence program.

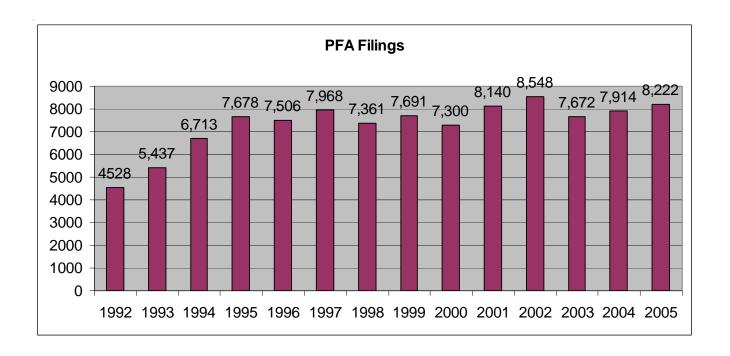
A person seeking relief under this act must have lived with the abuser either presently or in the past or have a child in common. A parent or an adult residing with a minor child may seek a petition on behalf of the minor child. As of July 1, 2002, persons in dating relationships also can apply for a protection order. Once an order is filed with the court a temporary order is issued and a hearing is set within 20 days. The final order can be issued for up to one year. No more than two orders can be filed within one year.

The 2006 Kansas Legislature passed two bills designed to assist those in need of protective orders. The first would fill the gap of previous statutes by making contact while being incarcerated a violation of PFA Act. The second, taking effect January 1, 2007, authorizes persons attempting to escape domestic violence to obtain a confidential address from the Secretary of State's office to use as a substitute legal mailing address.

All temporary, amended and final PFA orders are entered into the National Crime Information Center (NCIC) Protection Order File. This database is another tool to assist law enforcement officers in verifying the existence of an order quickly in order to provide better enforcement. However, an order does not need to be entered into NCIC in order to be enforced.

The following information reflects the number of PFA orders filed with Kansas district courts and reported to the Kansas Office of Judicial Administration.

#### Protection from Abuse Filings 1992-2005\*



YEAR	<b>FILINGS</b>	CHANGE
1992	4,528	
1993	5,437	20.08%
1994	6,713	23.47%
1995	7,678	14.38%
1996	7,506	-2.24%
1997	7,968	6.16%
1998	7,361	-7.62%
1999	7,691	4.48%
2000	7,300	-5.08%
2001	8,140	11.51%
2002	8,548	5.01%
2003	7,672	-10.25%
2004	7,914	3.15%
2005	8,222	3.89%

<sup>\*</sup>Information provided by the Kansas Office of Judicial Administration.

# Protection From Abuse Number of Filings

NDA=No Data Available

COUNTY	1992	1993	1994	1995	1996	1997	1998	1999	2000	2001	2002	2003	2004	2005
Allen	15	25	48	85	63	71	68	67	61	11	29	34	25	20
Anderson	17	39	24	30	35	28	14	38	60	42	38	43	37	40
Atchison	30	49	52	55	62	42	19	12	14	24	21	32	34	37
Barber	4	3	5	6	2	1	2	3	3	7	6	4	5	13
Barton	80	79	100	100	113	119	136	89	103	104	105	106	84	113
Bourbon	24	27	44	33	56	55	53	42	31	40	50	24	14	23
Brown	39	33	61	60	46	35	43	32	40	50	43	57	45	47
Butler	97	85	132	76	127	122	92	109	102	130	139	121	121	114
Chase	5	4	12	13	7	6	2	13	6	9	15	9	12	7
Chatauqua	7	16	10	13	13	18	12	9	23	21	10	15	16	9
Cherokee	82	85	107	96	65	67	56	48	25	34	42	43	52	37
Cheyenne	1	3	3	7	3	3	3	5	12	9	10	15	3	3
Clark	4	2	2	3	4	1	2	8	2	4	4	2	2	1
Clay	10	17	11	16	18	12	16	15	16	18	12	13	26	28
Cloud	17	23	14	25	23	26	30	49	38	28	26	23	25	24
Coffey	10	8	19	8	12	22	22	14	13	15	16	13	18	32
Comanche	1	2	6	7	5	3	1	0	0	4	3	2	0	0
Cowley	22	29	49	57	68	53	40	35	57	88	95	82	93	86
Crawford	88	123	189	186	173	174	128	134	122	72	105	98	92	93
Decatur	5	3	3	3	2	3	3	5	3	7	5	3	9	7
Dickinson	42	29	45	45	52	36	26	18	26	56	70	66	53	59
Doniphan	18	14	14	11	12	20	12	22	23	12	19	23	28	14
Douglas	135	151	170	224	240	259	231	242	231	297	328	258	213	230
Edwards	5	5	8	3	8	2	6	4	6	6	10	4	8	4
Elk	8	8	5	6	7	0	1	7	6	13	8	12	8	10
Ellis	56	34	35	29	37	32	28	48	44	40	54	53	62	55
Ellsworth	5	8	8	4	10	10	8	10	7	4	5	13	6	10
Finney	132	117	140	118	122	83	42	51	60	67	91	68	59	52
Ford	55	52	74	83	69	103	92	77	100	118	91	58	53	56
Franklin	45	95	125	126	110	141	86	125	83	81	124	116	132	142
Geary	313	268	241	169	167	145	124	161	142	194	159	117	174	134
Gove	0	0	2	2	1	0	2	3	2	1	1	2	0	3
Graham	2	4	4	2	4	1	4	0	4	6	3	2	1	5
Grant	6	7	24	31	36	32	20	34	30	9	4	20	27	14
Gray	2	0	4	0	5	2	0	1	5	7	4	1	1	5
Greeley	0	0	0	0	0	1	1	1	0	3	0	0	1	0
Greenwood	6	2	14	10	13	9	16	5	5	4	12	6	13	6
Hamilton	1	1	1	1	1	4	5	15	12	4	5	6	6	8

5

#### Protection From Abuse Number of Filings

NDA=No Data Available

COUNTY	1992	1993	1994	1995	1996	1997	1998	1999	2000	2001	2002	2003	2004	2005
Harper	1	1	4	4	7	10	7	13	10	28	37	26	7	9
Harvey	58	51	54	53	70	53	44	98	102	97	60	14	36	80
Haskell	2	1	3	2	4	1	1	2	1	0	0	5	2	2
Hodgeman	0	0	1	0	0	1	2	0	0	1	2	7	2	4
Jackson	7	9	16	25	22	24	23	35	19	35	59	42	33	35
Jefferson	10	21	26	28	24	23	20	21	26	34	53	63	31	36
Jewell	1	4	0	0	0	1	3	5	3	4	2	8	5	4
Johnson	464	447	517	700	711	774	592	593	702	846	852	872	772	814
Kearny	5	5	7	8	6	6	4	6	4	12	9	7	8	7
Kingman	2	2	6	12	12	21	14	8	11	13	15	9	21	16
Kiowa	0	4	0	3	6	7	3	6	5	4	4	4	6	7
Labette	47	60	76	63	83	91	72	57	50	41	57	34	43	41
Lane	0	1	0	1	1	2	1	1	0	4	6	2	3	4
Leavenworth	114	163	231	341	352	204	334	376	289	359	350	234	242	289
Lincoln	1	1	5	8	8	6	5	7	6	5	6	6	5	2
Linn	20	15	25	21	40	30	32	32	27	42	25	35	29	35
Logan	6	5	3	4	2	7	7	8	11	8	11	12	11	7
Lyon	NDA	112	122	138	95	97	102	140	101	86	104	101	90	90
Marion	17	19	21	28	34	32	30	20	22	28	73	19	26	35
Marshall	15	22	23	44	33	32	28	35	22	30	27	16	18	21
McPherson	18	35	0	49	37	38	46	51	58	69	14	67	66	51
Meade	0	0	0	1	1	3	3	1	2	1	1	1	1	4
Miami	104	82	84	109	100	119	123	101	89	147	99	112	133	97
Mitchell	2	3	6	5	10	10	13	6	6	8	10	14	7	8
Montgomery	NDA	173	188	177	149	151	158	161	144	55	60	73	75	66
Morris	15	12	21	22	17	11	22	14	24	9	24	9	13	19
Morton	6	11	7	6	8	3	2	3	1	2	13	15	8	9
Nemaha	6	4	12	13	8	14	11	21	12	15	25	11	18	15
Neosho	24	33	65	62	64	93	61	84	84	42	32	49	45	28
Ness	4	0	2	1	2	0	1	0	1	3	7	3	3	8
Norton	6	8	14	13	21	17	16	10	9	12	10	12	8	5
Osage	30	41	41	57	66	63	52	78	76	63	61	54	56	60
Osborne	6	2	10	4	6	6	5	1	4	2	6	7	10	7
Ottawa	0	4	5	7	7	11	12	1	10	10	9	7	10	9
Pawnee	23	9	18	26	15	27	23	28	24	27	15	33	24	34
Phillips	2	10	14	10	11	13	13	9	11	17	7	11	11	15
Pottawatomie	10	13	24	34	23	35	30	40	38	46	55	47	60	61
Pratt	5	5	9	3	16	10	17	17	27	15	25	32	19	35

#### Protection From Abuse Number of Filings

NDA=No Data Available

COUNTY	1992	1993	1994	1995	1996	1997	1998	1999	2000	2001	2002	2003	2004	2005
Rawlins	0	1	0	0	1	0	0	1	4	0	4	0	3	1
Reno	NDA	212	205	228	198	312	362	341	387	316	351	294	286	336
Republic	3	8	4	5	9	3	3	4	4	10	6	3	10	3
Rice	17	17	11	18	16	24	20	16	26	20	38	32	33	41
Riley	48	60	67	92	95	93	83	99	100	130	86	92	124	122
Rooks	3	1	10	5	8	8	5	8	7	10	9	5	7	7
Rush	2	1	5	2	2	1	0	1	1	3	7	1	3	1
Russell	13	16	23	20	20	29	29	25	34	23	26	24	13	14
Saline	NDA	138	201	250	216	269	213	263	248	297	294	271	275	306
Scott	3	3	2	9	5	5	3	2	8	6	4	5	4	4
Sedgwick	968	985	1,319	1,626	1,419	1,612	1,583	1,683	1209	1406	1637	1746	1923	2025
Seward	36	23	50	44	72	36	41	53	66	56	68	75	75	43
Shawnee	662	711	784	856	792	869	850	707	677	803	716	628	771	814
Sheridan	3	10	4	2	1	1	3	4	3	3	5	3	1	3
Sherman	6	11	9	9	11	17	16	21	23	13	20	15	11	26
Smith	4	10	6	5	5	8	1	5	5	6	10	10	7	12
Stafford	4	0	3	6	16	4	12	14	12	9	6	12	12	9
Stanton	0	3	3	4	5	3	0	0	2	1	1	2	2	3
Stevens	0	0	7	4	6	8	8	3	7	8	5	3	8	12
Sumner	10	3	11	21	31	32	28	36	37	62	57	79	71	65
Thomas	8	13	12	10	26	30	24	27	23	18	28	15	17	29
Trego	1	3	5	3	4	3	1	3	2	3	2	2	4	5
Wabaunsee	2	7	13	4	11	5	8	4	6	14	9	9	17	8
Wallace	4	3	4	8	5	2	8	2	6	5	5	0	5	4
Washington	0	2	6	12	9	7	7	6	5	2	3	5	8	7
Wichita	0	4	3	5	2	3	2	0	1	2	1	3	1	1
Wilson	10	28	35	40	43	45	44	42	25	8	12	18	11	18
Woodson	0	5	6	11	16	9	14	15	9	6	3	5	8	8
Wyandotte	301	321	440	554	600	743	615	666	815	1,041	1148	678	689	685
Totals:	4,528	5,437	6,713	7,678	7,506	7,968	7,361	7,691	7,300	8,140	8,548	7,672	7,914	8222

# Violations of a Protective Order K.S.A.21-3843 Reported to Law Enforcement by County 2005

Allen 1 McPherson 5 Anderson 3 Anderson 3 Marion 1 1 Alchison 4 Marshall 0 Barber 2 Meade 0 0	County	Number of Reported violations	County	Number of Reported violations
Atchison         4         Marshall         0           Barber         2         Meade         0           Barton         NR         Miami         25           Bourbon         1         Michell         0           Brown         1         Montgomery         7           Butler         14         Mortins         0           Chauch         0         Mortin         0           Chauch         0         Nembah         1           Chauch         0         Nembah         1           Cherokee         4         Neosho         5           Cheyeme         0         Ness         NR           Clark         0         Notam         1           Clark         0         Notam         1           Clark         0         Osage         0           Cloud         8         Osage         0           Cloud         15				
Barber				
Barton   NR   Mismi   25   Second   1   Mitchell   0   0   1   1   Montgomery   7   1   1   1   1   1   1   1   1   1				
Bourbon				
Brown   1				
Buller				
Chase         0         Morton         0           Chautauqua         0         Nemaha         1           Cherokee         4         Nessho         5           Cheyenne         0         Ness         NR           Clark         0         Norton         1           Clay         4         Osage         0           Cloud         8         Osborne         0           Coffey         0         Ottawa         1           Comanche         0         Pawnee         1           Comanche         0         Pawnee         1           Cowley         15         Phillips         0           Crawford         8         Pottawatomie         22           Decatur         0         Pratt         0           Doilpian         0         Reno         36           Douglas         93         Republic         0           Elik         0         Rice         1           Elik         0         Riley         89           Elis         9         Rush         0           Ford         8         Saline         64           Frankili				
Chartauqua         0         Nemaha         1           Cherokee         4         Ness         NR           Cheyenne         0         Norton         1           Clark         0         Norton         1           Clary         4         Osage         0           Cloud         8         Osborne         0           Coffey         0         Ottawa         1           Comanche         0         Pawnee         1           Cowley         15         Phillips         0           Crawford         8         Pottawatonie         22           Decatur         0         Pratt         0           Doniphan         0         Reno         36           Douglas         93         Republic         0           Douglas         93         Republic         0           Elik         0         Rice         1           Elik         0         Rice         1           Elik         0         Riley         89           Elis         9         Rooks         0           Elisworth         0         Rush         0           Gorar				
Cherekee				
Cheyenne				
Clark				
Clay				
Cloud         8         Osborne         0           Coffey         0         Ottawa         1           Comanche         0         Pawnee         1           Cowley         15         Philips         0           Crawford         8         Pottawatomie         22           Decatur         0         Pratt         0           Dickinson         1         Rawlins         0           Donjphan         0         Reno         36           Douglas         93         Republic         0           Edwards         0         Rice         1           Elw         0         Rice         1           Elk         0         Rice         1           Elk         0         Rice         1           Elk         0         Rice         1           Ellis         9         Rooks         0           Ellis         9         Rooks         0           Ellis         9         Rooks         0           Finney         29         Russell         0           Ford         8         Saline         64           Franklin         15 <td></td> <td></td> <td></td> <td></td>				
Coffey         0         Ottawa         1           Comanche         0         Pawnee         1           Cowley         15         Phillips         0           Crawford         8         Pottawatomie         22           Decatur         0         Pratt         0           Dickinson         1         Rawlins         0           Doniphan         0         Reno         36           Douglas         93         Republic         0           Edwards         0         Rice         1           Elik         0         Riley         89           Ellis         9         Rooks         0           Ellis         9         Rooks         0           Ellis         9         Rooks         0           Finney         29         Russell         0           Ford         8         Saline         64           Franklin         15         Scott         0           Geary         26         Sedgwick         281           Gove         0         Seward         7           Graham         0         Sheridan         0           Gray <td></td> <td></td> <td></td> <td></td>				
Comarche Cowley         15         Pawnee         1           Cowley         15         Phillips         0           Crawford         8         Pottawatomie         22           Decatur         0         Pratt         0           Dickinson         1         Rawlins         0           Doniphan         0         Reno         36           Donighan         0         Republic         0           Edwards         0         Rice         1           Elik         0         Rice         1           Elik         0         Rice         1           Ellis         9         Rooks         0           Ellis         9         Rooks         0           Ellis         9         Rooks         0           Ellis         9         Russell         0           Ford         8         Saline         64           Franklin         15         Scott         0           Geary         26         Sedgwick         281           Gove         0         Seward         7           Grant         0         Sherman         0           Gray				
Cowley         15         Phillips         0           Crawford         8         Pottawatomie         22           Decatur         0         Pratt         0           Dickinson         1         Rawlins         0           Doniphan         0         Reno         36           Douglas         93         Republic         0           Elw         0         Rice         1           Ellk         0         Riley         89           Ellik         0         Riley         89           Ellis         9         Rooks         0           Ellsworth         0         Rush         0           Finney         29         Russell         0           Ford         8         Saline         64           Franklin         15         Scott         0           Geary         26         Sedgwick         281           Gove         0         Seward         7           Graham         0         Sharmea         13           Grant         0         Sherman         6           Gray         2         Sherman         6           Greeley <td>-</td> <td></td> <td></td> <td></td>	-			
Crawford         8         Pottawatomie         22           Decatur         0         Pratt         0           Dickinson         1         Rawlins         0           Doniphan         0         Reno         36           Douglas         93         Republic         0           Edwards         0         Rice         1           Ellk         0         Riley         89           Ellis         9         Rooks         0           Ellis         9         Rooks         0           Ellis         9         Rooks         0           Ellis         9         Rush         0           Finney         29         Russell         0           Ford         8         Saline         64           Franklin         15         Scott         0           Geary         26         Sedgwick         281           Gove         0         Seward         7           Grah         0         Sheridan         0           Gray         2         Sheriman         0           Gray         2         Sheriman         0           Gray				
Decatur         0         Pratt         0           Dickinson         1         Rawlins         0           Doniphan         0         Reno         36           Douglas         93         Republic         0           Edwards         0         Rice         1           Elk         0         Riley         89           Ellis         9         Rooks         0           Ellisworth         0         Russh         0           Finney         29         Russell         0           Ford         8         Saline         64           Franklin         15         Scott         0           Gove         0         Seward         7           Graham         0         Shawnee**         13           Grant         0         Sheridan         0           Gray         2         Sherman         6           Greeley         1         Smith         0           Greeley         1         Smith         0           Greenwood         0         Stafford         5           Harvey         15         Sumer         2           Haskell	•			
Dickinson         1         Rawlins         0           Doniphan         0         Reno         36           Douglas         93         Republic         0           Edwards         0         Rice         1           Elk         0         Riley         89           Ellis         9         Rooks         0           Ellisworth         0         Rush         0           Finney         29         Rush         0           Finney         29         Rush         0           Ford         8         Saline         64           Franklin         15         Scott         0           Geary         26         Sedgwick         281           Gove         0         Seward         7           Graham         0         Sheridan         0           Graham         0         Sheridan         0           Gray         2         Sherman         6           Greeley         1         Smith         0           Greeley         1         Smith         0           Harvey         15         Sumer         2           Harvey				
Doniphan         0         Reno         36           Douglas         93         Republic         0           Edwards         0         Rice         1           Elk         0         Riley         89           Ellk         9         Rooks         0           Ellisworth         0         Rush         0           Finney         29         Russell         0           Ford         8         Saline         64           Franklin         15         Scott         0           Geary         26         Sedgwick         281           Gove         0         Seward         7           Graham         0         Shawnee**         13           Grant         0         Sherman         6           Gray         2         Sherman         6           Greeley         1         Smith         0           Greeley         1         Smith         0           Greenwood         0         Stanton         0           Harvey         15         Sumner         2           Haskell         0         Trego         0           Hodgeman				
Douglas         93         Republic         0           Edwards         0         Rice         1           Ellk         0         Riley         89           Ellis         9         Rooks         0           Ellisworth         0         Rush         0           Finney         29         Rush         0           Finney         29         Russell         0           Ford         8         Saline         64           Franklin         15         Scott         0           Geary         26         Sedgwick         281           Gove         0         Seward         7           Grant         0         Sharmee**         13           Grant         0         Sheridan         0           Gray         2         Sherman         6           Greeley         1         Smith         0           Greeley         1         Smith         0           Hamilton         0         Stafford         5           Hamilton         0         Staton         0           Harvey         15         Sumner         2           Haskell				
Edwards         0         Rice         1           Elk         0         Riley         89           Ellis         9         Rooks         0           Ellsworth         0         Rush         0           Finney         29         Russell         0           Ford         8         Saline         64           Franklin         15         Scott         0           Geary         26         Sedgwick         281           Gove         0         Seward         7           Graham         0         Shawnee**         13           Grant         0         Sheridan         0           Gray         2         Sherman         6           Greeley         1         Smith         0           Greeley         1         Smith         0           Greenwood         0         Stafford         5           Hamilton         0         Stafford         5           Harvey         15         Sumner         2           Haskell         0         Thomas         3           Hodgeman         0         Trego         0           Jackson	•			
Elik         0         Riley         89           Ellis         9         Rooks         0           Ellsworth         0         Rush         0           Finney         29         Russell         0           Ford         8         Saline         64           Franklin         15         Scott         0           Geary         26         Sedgwick         281           Gove         0         Seward         7           Graham         0         Shawnee**         13           Grant         0         Sheridan         0           Gray         2         Sherman         6           Greeley         1         Smith         0           Greeley         1         Smith         0           Greenwood         0         Stafford         5           Hamilton         0         Stanton         0           Harvey         15         Sumner         2           Harvey         15         Sumner         2           Haskell         0         Thomas         3           Hodgeman         0         Trego         0           Jackson <td></td> <td></td> <td></td> <td></td>				
Ellis				
Ellsworth         0         Rush         0           Finney         29         Russell         0           Ford         8         Saline         64           Franklin         15         Scott         0           Geary         26         Sedgwick         281           Gove         0         Seward         7           Graham         0         Shavnee**         13           Grant         0         Sheridan         0           Gray         2         Sherman         6           Greeley         1         Smith         0           Greenwood         0         Stafford         5           Hamilton         0         Stafford         5           Harvey         15         Sumner         2           Harvey         15         Sumner         2           Haskell         0         Thomas         3           Hodgeman         0         Trego         0           Jackson         5         Wabaunsee         0           Jefferson         3         Wallace         0           Johnson**         87         Wichita         2				
Finney         29         Russell         0           Ford         8         Saline         64           Franklin         15         Scott         0           Geary         26         Sedgwick         281           Gove         0         Seward         7           Graham         0         Shawnee**         13           Grant         0         Sheridan         0           Gray         2         Sherman         6           Greeley         1         Smith         0           Greeley         1         Smith         0           Greenwood         0         Stafford         5           Hamilton         0         Stanton         0           Harvey         15         Sumner         2           Harvey         15         Sumner         2           Haskell         0         Thomas         3           Hodgeman         0         Trego         0           Jackson         5         Wabunsee         0           Jefferson         3         Wallace         0           Johnson**         87         Wichita         2				
Ford         8         Saline         64           Franklin         15         Scott         0           Geary         26         Sedgwick         281           Gove         0         Seward         7           Graham         0         Shawnee**         13           Grant         0         Sheridan         0           Gray         2         Sherman         6           Greeley         1         Smith         0           Greenwood         0         Stafford         5           Hamilton         0         Stanton         0           Harvey         15         Sumner         2           Harvey         15         Sumner         2           Haskell         0         Thomas         3           Hodgeman         0         Trego         0           Jackson         5         Wabaunsee         0           Jefferson         3         Wallace         0           Jewell         NR         Washington         0           Johnson**         87         Wichita         2           Kearny         0         Woodson         0				
Franklin         15         Scott         0           Geary         26         Sedgwick         281           Gove         0         Seward         7           Graham         0         Shawnee**         13           Grant         0         Sheridan         0           Gray         2         Sherman         6           Greeley         1         Smith         0           Greenwood         0         Stafford         5           Hamilton         0         Stanton         0           Harper         0         Stevens         2           Harvey         15         Sumner         2           Haskell         0         Thomas         3           Hodgeman         0         Trego         0           Jackson         5         Wabaunsee         0           Jefferson         3         Wallace         0           Jewell         NR         Washington         0           Johnson**         87         Wichita         2           Kearny         0         Wilson         12           Kingman         0         Woodson         0	•			
Geary         26         Sedgwick         281           Gove         0         Seward         7           Graham         0         Shawnee**         13           Grant         0         Sheridan         0           Gray         2         Sherman         6           Greeley         1         Smith         0           Greenwood         0         Stafford         5           Hamilton         0         Stanton         0           Harper         0         Stevens         2           Harvey         15         Sumner         2           Haskell         0         Thomas         3           Hodgeman         0         Trego         0           Jackson         5         Wabaunsee         0           Jefferson         3         Wallace         0           Jewell         NR         Washington         0           Johnson**         87         Wichita         2           Kearny         0         Wison         12           Kingman         0         Woodson         0           Kiowa         0         Wyandotte**         4 <tr< td=""><td></td><td></td><td></td><td></td></tr<>				
Gove         0         Seward         7           Graham         0         Shawnee**         13           Grant         0         Sheridan         0           Gray         2         Sherman         6           Greeley         1         Smith         0           Greenwood         0         Stafford         5           Hamilton         0         Stanton         0           Hamilton         0         Stevens         2           Harvey         15         Sumner         2           Haskell         0         Thomas         3           Hodgeman         0         Trego         0           Jackson         5         Wabaunsee         0           Jefferson         3         Wallace         0           Jewell         NR         Washington         0           Johnson**         87         Wichita         2           Kearny         0         Wilson         12           Kingman         0         Woodson         0           Kiowa         0         Wyandotte**         4           Labette         4         Kansas Highway Patrol         4				
Graham         0         Shawnee**         13           Grant         0         Sheridan         0           Gray         2         Sherman         6           Greeley         1         Smith         0           Greenwood         0         Stafford         5           Hamilton         0         Stanton         0           Harper         0         Stevens         2           Harvey         15         Sumner         2           Haskell         0         Thomas         3           Hodgeman         0         Trego         0           Jackson         5         Wabaunsee         0           Jefferson         3         Wallace         0           Jewell         NR         Washington         0           Johnson**         87         Wichita         2           Kearny         0         Wilson         12           Kingman         0         Woodson         0           Kiowa         0         Wyandotte**         4           Labette         4         Kansas Highway Patrol         4           Lane         0         Tribal Agencies         1<				
Grant         0         Sheridan         0           Gray         2         Sherman         6           Greeley         1         Smith         0           Greenwood         0         Stafford         5           Hamilton         0         Stanton         0           Harper         0         Stevens         2           Harvey         15         Sumner         2           Haskell         0         Thomas         3           Hodgeman         0         Trego         0           Jackson         5         Wabaunsee         0           Jewell         NR         Washington         0           Jewell         NR         Washington         0           Johnson**         87         Wichita         2           Kearny         0         Wilson         12           Kingman         0         Woodson         0           Kiowa         0         Wyandotte**         4           Labette         4         Kansas Highway Patrol         4           Laavenworth         75         Total         1,047           Lincoln         0         Tribal Agencies				
Gray         2         Sherman         6           Greeley         1         Smith         0           Greenwood         0         Stafford         5           Hamilton         0         Stanton         0           Harvey         15         Stevens         2           Harvey         15         Sumner         2           Haskell         0         Thomas         3           Hodgeman         0         Trego         0           Jackson         5         Wabaunsee         0           Jefferson         3         Wallace         0           Jewell         NR         Washington         0           Johnson**         87         Wichita         2           Kearny         0         Wilson         12           Kingman         0         Woodson         0           Kiowa         0         Wyandotte**         4           Labette         4         Kansas Highway Patrol         4           Laavenworth         75         Total         1,047           Lincoln         0         Logan         1,047				
Greeley         1         Smith         0           Greenwood         0         Stafford         5           Hamilton         0         Stanton         0           Harper         0         Stevens         2           Harvey         15         Sumner         2           Haskell         0         Thomas         3           Hodgeman         0         Trego         0           Jackson         5         Wabaunsee         0           Jewell         NR         Washington         0           Jewell         NR         Washington         0           Johnson**         87         Wichita         2           Kearny         0         Wilson         12           Kingman         0         Woodson         0           Kiowa         0         Wyandotte**         4           Labette         4         Kansas Highway Patrol         4           Lane         0         Tribal Agencies         1,047           Lincoln         0         Logan         1,047				
Greenwood         0         Stafford         5           Hamilton         0         Stanton         0           Harper         0         Stevens         2           Harvey         15         Sumner         2           Haskell         0         Thomas         3           Hodgeman         0         Trego         0           Jackson         5         Wabaunsee         0           Jefferson         3         Wallace         0           Jewell         NR         Washington         0           Johnson**         87         Wichita         2           Kearny         0         Wilson         12           Kingman         0         Woodson         0           Kiowa         0         Wyandotte**         4           Labette         4         Kansas Highway Patrol         4           Lane         0         Tribal Agencies         1           Lincoln         0         Total         1,047				
Hamilton       0       Stanton       0         Harper       0       Stevens       2         Harvey       15       Sumner       2         Haskell       0       Thomas       3         Hodgeman       0       Trego       0         Jackson       5       Wabunsee       0         Jefferson       3       Wallace       0         Jewell       NR       Washington       0         Johnson**       87       Wichita       2         Kearny       0       Wilson       12         Kingman       0       Woodson       0         Kiowa       0       Wyandotte**       4         Labette       4       Kansas Highway Patrol       4         Lane       0       Tribal Agencies       1         Lincoln       0       Total       1,047				
Harper       0       Stevens       2         Harvey       15       Sumner       2         Haskell       0       Thomas       3         Hodgeman       0       Trego       0         Jackson       5       Wabaunsee       0         Jefferson       3       Wallace       0         Jewell       NR       Washington       0         Johnson**       87       Wichita       2         Kearny       0       Wilson       12         Kingman       0       Woodson       0         Kiowa       0       Wyandotte**       4         Labette       4       Kansas Highway Patrol       4         Lane       0       Tribal Agencies       1         Leavenworth       75       Total       1,047         Linn       0       Logan       0       0				
Harvey       15       Sumner       2         Haskell       0       Thomas       3         Hodgeman       0       Trego       0         Jackson       5       Wabaunsee       0         Jefferson       3       Wallace       0         Jewell       NR       Washington       0         Johnson**       87       Wichita       2         Kearny       0       Wilson       12         Kingman       0       Woodson       0         Kiowa       0       Wyandotte**       4         Labette       4       Kansas Highway Patrol       4         Lane       0       Tribal Agencies       1         Leavenworth       75       Total       1,047         Lincoln       0       Total       1,047				
Haskell       0       Thomas       3         Hodgeman       0       Trego       0         Jackson       5       Wabaunsee       0         Jefferson       3       Wallace       0         Jewell       NR       Washington       0         Johnson**       87       Wichita       2         Kearny       0       Wilson       12         Kingman       0       Woodson       0         Kiowa       0       Wyandotte**       4         Labette       4       Kansas Highway Patrol       4         Lane       0       Tribal Agencies       1         Leavenworth       75       Total       1,047         Lincoln       0       Total       1,047				
Hodgeman       0       Trego       0         Jackson       5       Wabaunsee       0         Jefferson       3       Wallace       0         Jewell       NR       Washington       0         Johnson**       87       Wichita       2         Kearny       0       Wilson       12         Kingman       0       Woodson       0         Kiowa       0       Wyandotte**       4         Labette       4       Kansas Highway Patrol       4         Lane       0       Tribal Agencies       1         Leavenworth       75       Total       1,047         Lincoln       0       Total       1,047				
Jackson       5       Wabaunsee       0         Jefferson       3       Wallace       0         Jewell       NR       Washington       0         Johnson**       87       Wichita       2         Kearny       0       Wilson       12         Kingman       0       Woodson       0         Kiowa       0       Wyandotte**       4         Labette       4       Kansas Highway Patrol       4         Lane       0       Tribal Agencies       1         Leavenworth       75       Total       1,047         Lincoln       0       Total       1,047				
Jefferson       3       Wallace       0         Jewell       NR       Washington       0         Johnson**       87       Wichita       2         Kearny       0       Wilson       12         Kingman       0       Woodson       0         Kiowa       0       Wyandotte**       4         Labette       4       Kansas Highway Patrol       4         Lane       0       Tribal Agencies       1         Leavenworth       75       Total       1,047         Linn       0       O       Logan       0				
Jewell         NR         Washington         0           Johnson**         87         Wichita         2           Kearny         0         Wilson         12           Kingman         0         Woodson         0           Kiowa         0         Wyandotte**         4           Labette         4         Kansas Highway Patrol         4           Lane         0         Tribal Agencies         1           Leavenworth         75         Total         1,047           Lincoln         0         0         1           Logan         0         0         0         0				
Johnson**       87       Wichita       2         Kearny       0       Wilson       12         Kingman       0       Woodson       0         Kiowa       0       Wyandotte**       4         Labette       4       Kansas Highway Patrol       4         Lane       0       Tribal Agencies       1         Leavenworth       75       Total       1,047         Lincoln       0       Total       1,047         Linn       0       O       Total       1,047				
Kearny       0       Wilson       12         Kingman       0       Woodson       0         Kiowa       0       Wyandotte**       4         Labette       4       Kansas Highway Patrol       4         Lane       0       Tribal Agencies       1         Leavenworth       75       Total       1,047         Lincoln       0       Total       1,047         Linn       0       0       1,047				
Kingman       0       Woodson       0         Kiowa       0       Wyandotte**       4         Labette       4       Kansas Highway Patrol       4         Lane       0       Tribal Agencies       1         Leavenworth       75       Total       1,047         Linn       0       Logan       0				
Kiowa 0 Wyandotte** 4 Labette 4 Kansas Highway Patrol 4 Lane 0 Tribal Agencies 1 Leavenworth 75 Lincoln 0 Linn 0 Logan 0				
Labette       4       Kansas Highway Patrol       4         Lane       0       Tribal Agencies       1         Leavenworth       75       Total       1,047         Lincoln       0       1,047         Linn       0       0       0         Logan       0       0       0				
Lane 0 Tribal Agencies 1 Leavenworth 75 Lincoln 0 Total 1,047 Linn 0 Logan 0				
Leavenworth 75 Lincoln 0 Linn 0 Logan 0				
Lincoln 0 Total 1,047 Linn 0 Logan 0			7110di 7 igo110100	•
Linn 0 Logan 0			Total	1,047
Logan 0				
•				
	_			

<sup>\*\*</sup> some large cities did not report data in these counties. This includes; Olathe, Overland Park, Lenexa, Topeka, and Kansas City.

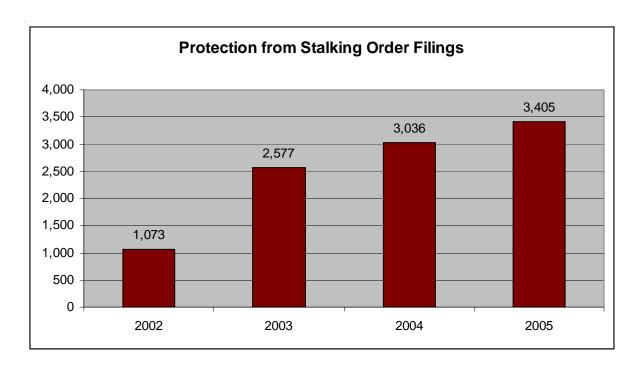
# Protection from Stalking Act

#### K.S.A. 60-31a01 through 60-31a09

The Kansas Legislature created the Protection from Stalking Act (PSA) during the 2002 session. The statute is to be "liberally construed to protect victims of stalking and to facilitate access to judicial protection for stalking victims, whether represented by counsel or proceedings pro se." The PSA allows the court to refrain a defendant from harassing, telephoning, contacting or otherwise communicating with the victim. A protection from stalking order is a court order for the purpose of preventing stalking behavior against the victim. A person seeking relief under this act may obtain an order from the clerk of the district court in the county where the stalking occurred. Once an order is filed with the court a temporary order is issued and a hearing is set within 20 days. A final order may be issued for a period of one year. However, "upon motion by the plaintiff, such a period may be extended for an additional year."

The following information reports the number of Protection from Stalking orders filed with Kansas district courts and reported to the Kansas Office of Judicial Administration.

# Protection From Stalking Orders Number of Court Filings 2002\*-2005



# Protection from Stalking Order Court Filings

2002*	1,073
2003	2,577
2004	3,036
2005	3,405

\*The Protection from Stalking Orders law became effective July 1, 2002.

The 2002 data is for six months.

#### Protection from Stalking Order Number of Court Filings\* 2005

Allen         6         Logan         8           Anderson         31         Lyon         32           Archison         3         Marion         0           Barber         21         Marshall         4           Barton         47         McPherson         22           Bourbon         6         Meade         6           Brown         7         McPherson         22           Bourbon         6         Meade         6           Brown         7         Michell         2           Chase         3         Montgomery         5           Chase         3         Montgomery         5           Chase         3         Montgomery         5           Cherokee         1         Montgomery         5           Cherokee         3         Montgomery         5           Cherokee         1         Montgomery         5           Cherokee         1         Montgomery         5           Cherokee         1         Nortgomery         6           Clay         6         Ness         3           Clay         6         Ness         3      <	<b>COUNTY</b>	<b>FILINGS</b>	<u>COUNTY</u>	<u>FILINGS</u>
Anderson 31	Allen		Logan	8
Atchison         3         Marion         0           Barber         21         Marshall         4           Barton         47         McPherson         22           Bourbon         6         McPherson         22           Bourbon         7         Michell         2           Butler         42         Mitchell         2           Chase         3         Mortion         40           Chase         3         Mortion         40           Charkauqua         1         Mortion         40           Cheyenne         2         Nemaha         8           Cheyenne         2         Nemaha         8           Clark         1         Neosho         0           Clary         6         Ness         3           Cloud         1         Norton         1           Coffey         16         Osage         40           Comanche         1         Osborne         2           Cowley         26         Ottawa         1           Crawford         6         Pawnee         11           Deckinson         16         Pottwatomie         2      <	Anderson		_	32
Barber         21         Marshall         4           Barton         47         McPherson         22           Bourbon         6         Meade         6           Brown         7         Miami         23           Buller         42         Mitchell         2           Chasse         3         Montgomery         5           Chark         1         Morris         6           Chevokee         3         Monton         40           Cheyenne         2         Nemana         8           Clay         6         Ness         3           Clay         6         Ness         3           Cloud         1         Ness         3           Cloud         1         Notron         1           Coffey         16         Osage         40           Comanche         1         Osborne         2           Cowley         26         Ottawa         4           Crawford         6         Pawnee         11           Decatur         0         Phillips         2           Chikinson         16         Pottawatomie         34	Atchison			
Batton         47         McPherson         22           Bourbon         6         Meade         6           Brown         7         Miami         23           Butler         42         Mitchell         2           Chase         3         Morton         2           Chatauqua         1         Morton         40           Cheyenne         2         Nemaha         8           Clark         1         Neosho         0           Clark         1         Neosho         0           Clay         6         Ness         3           Cloud         1         Norton         1           Corley         16         Osage         40           Comanche         1         Osborne         2           Cowley         26         Ottawa         4           Crawford         6         Pawnee         11           Decatur         0         Phillips         2           Dickinson         16         Potawatomie         3           Douglas         139         Rawlins         1           Elix         0         Republic         2 <td< td=""><td>Barber</td><td></td><td></td><td></td></td<>	Barber			
Bourbon         6         Meade         6           Brown         7         Miami         23           Buller         42         Mitchell         2           Chase         3         Montgomery         5           Chase         3         Morton         40           Cherokee         3         Morton         40           Cheyenne         2         Nemaha         8           Clark         1         Neosho         0           Clark         1         Neosho         0           Clark         1         Neosho         0           Clark         1         Noton         1           Clark         1         Noton         1           Clark         1         Noton         1           Clark         1         Noton         1           Coffey         16         Osage         40           Comanche         1         Osborne         2           Cowley         26         Ottawa         4           Crawford         6         Pawnee         11           Decatur         0         Prawnee         11           Doulpias	Barton	47		22
Brown         7         Miami         23           Butler         42         Mitchell         2           Chase         3         Montgomery         5           Chataugua         1         Morris         6           Cheyene         2         Nemaha         8           Cheyenne         2         Nemaha         8           Clay         6         Ness         3           Cloud         1         Norton         1           Coffey         16         Osage         40           Comanche         1         Osborne         2           Cowley         26         Ottawa         4           Crawford         6         Pawnee         11           Decatur         0         Phillips         2           Cowley         26         Ottawa         4           Terawford         6         Pawnee         11           Dickinson         16         Pottawatomie         34           Doriphan         6         Pratt         7           Douglas         139         Rawlins         1           Edwards         2         Reno         70	Bourbon			
Buller         42         Mitchell         2           Chase         3         Montgomery         5           Chatauqua         1         Morris         6           Cherokee         3         Morton         40           Cheyenne         2         Nemaha         8           Clark         1         Neosho         0           Clark         1         Neosho         0           Clark         1         Neosho         0           Clark         1         Neosho         0           Clark         1         Norton         1           Clorder         16         Osage         40           Comanche         1         Osborne         2           Cowley         26         Ottawa         4           Crawford         6         Pawnee         11           Decatur         0         Phillips         2           Dickinson         16         Pottawatomie         34           Doriphan         6         Pratt         7           Douglas         139         Rawlins         1           Elix         0         Republic         2	Brown			
Chatauqua         1         Morris         6           Cherokee         3         Morton         40           Cheyenne         2         Nemahaa         8           Clark         1         Neosho         0           Clark         1         Ness         3           Cloud         1         Norton         1           Coffey         16         Osage         40           Comelo         1         Osborne         2           Cowley         26         Ottawa         4           Crawford         6         Pawnee         11           Decatur         0         Phillips         2           Dickinson         16         Pottawatomie         34           Doniphan         6         Pratt         7           Douglas         1399         Rawlins         1           Edwards         2         Reno         70           Elik         0         Republic         2           Elis         11         Rice         6           Ellisworth         2         Riley         47           Finney         14         Rooks         5           <	Butler		Mitchell	
Chatauqua         1         Morris         6           Cherokee         3         Morton         40           Cheyenne         2         Nemaha         8           Clark         1         Neosho         0           Clay         6         Ness         3           Cloud         1         Norton         1           Coffey         16         Osage         40           Comanche         1         Osborne         2           Cowley         26         Ottawa         4           Crawford         6         Pawnee         11           Decatur         0         Phillips         2           Decatur         0         Phillips         2           Douglas         139         Rawins         1           Douglas         1399         Rawins         1           Edwards         2         Reno         70           Elik         0         Republic         2           Elik         1         Republic         2           Elisworth         2         Riley         47           Finney         14         Rooks         5           Fo	Chase	3	Montgomery	5
Cheyenne         2         Nemaha         8           Clark         1         Neosho         0           Clark         1         Ness         3           Cloud         1         Norton         1           Coffey         16         Osage         40           Comanche         1         Osborne         2           Cowley         26         Ottawa         4           Crawford         6         Pawnee         11           Decatur         0         Phillips         2           Dickinson         16         Pottawatomie         34           Doriphan         6         Pratt         7           Douglas         1399         Rawlins         1           Edwards         2         Reno         70           Elk         0         Republic         2           Elk         0         Republic         2           Ellsworth         2         Riley         47           Finney         14         Rooks         5           Ford         15         Rush         1           Franklin         67         Russell         12	Chatauqua			6
Cheyenne         2         Nemaha         8           Clark         1         Neosho         0           Clay         6         Ness         3           Cloud         1         Norton         1           Coffey         16         Osage         40           Comanche         1         Osborne         2           Cowley         26         Ottawa         4           Crawford         6         Pawnee         11           Decatur         0         Phillips         2           Decatur         0         Phillips         2           Dickinson         16         Pottawatomie         34           Donijahan         6         Pratt         7           Douglas         139         Rawins         1           Elwards         2         Reno         70           Elik         0         Republic         2           Elk         0         Republic         2           Ellis         11         Rice         6           Ellisworth         2         Riley         47           Finney         14         Rooks         5           F			Morton	40
Clark         1         Neosho         0           Clay         6         Ness         3           Cloud         1         Norton         1           Coffey         16         Osage         40           Comanche         1         Osborne         2           Cowley         26         Ottawa         4           Crawford         6         Pawnee         11           Decatur         0         Phillips         2           Dickinson         16         Pottawatomie         34           Dorighan         6         Pratt         7           Douglas         139         Rawlins         1           Edwards         2         Reno         70           Elk         0         Republic         2           Ellis         11         Rice         6           Ellis         11         Rice         6           Ellisworth         2         Riley         47           Finney         14         Rooks         5           Ford         15         Rush         1           Franklin         67         Russell         12           Geary<	Cheyenne		Nemaha	
Cloud         1         Norton         1           Coffey         16         Osage         40           Comanche         1         Osborne         2           Cowley         26         Ottawa         4           Crawford         6         Pawnee         11           Decatur         0         Phillips         2           Dickinson         16         Pottawatomie         34           Doniphan         6         Pratt         7           Douglas         139         Rawlins         1           Edwards         2         Reno         70           Elk         0         Republic         2           Ells         11         Rice         6           Ellsworth         2         Riley         47           Finney         14         Rooks         5           Ford         15         Rush         1           Franklin         67         Russell         12           Geary         70         Saline         43           Gove         0         Scott         0           Grant         1         Seward         18           Gra			Neosho	
Cloud         1         Norton         1           Coffey         16         Osage         40           Comanche         1         Osborne         2           Cowley         26         Ottawa         4           Crawford         6         Pawnee         11           Decatur         0         Phillips         2           Dickinson         16         Pottawatomie         34           Doniphan         6         Pratt         7           Douglas         139         Rawlins         1           Edwards         2         Reno         70           Elk         0         Republic         2           Ellis         11         Rice         6           Ellis         11         Rice         6           Ellisorth         2         Riley         47           Finney         14         Rooks         5           Ford         15         Rush         1           Franklin         67         Russell         12           Geary         70         Saline         43           Gove         0         Scott         0           Grah			Ness	
Comanche         1         Osborne         2           Cowley         26         Ottawa         4           Crawford         6         Pawnee         11           Decatur         0         Phillips         2           Dickinson         16         Pottawatomie         34           Doniphan         6         Pratt         7           Douglas         139         Rawlins         1           Edwards         2         Reno         70           Elk         0         Republic         2           Ellis         11         Rice         6           Ellisworth         2         Riley         47           Finney         14         Rooks         5           Ford         15         Rush         1           Franklin         67         Russell         12           Geary         70         Saline         43           Gove         0         Scott         0           Graham         0         Scott         0           Grant         1         Seward         18           Gray         2         Sharidan         0           Gr			Norton	
Comanche         1         Osborne         2           Cowley         26         Ottawa         4           Crawford         6         Pawnee         11           Decatur         0         Phillips         2           Dickinson         16         Pottawatomie         34           Doniphan         6         Pratt         7           Douglas         139         Rawlins         1           Edwards         2         Reno         70           Elk         0         Republic         2           Ellis         11         Rice         6           Ellisworth         2         Riley         47           Finney         14         Rooks         5           Ford         15         Rush         1           Franklin         67         Russell         12           Gary         70         Saline         43           Gove         0         Scott         0           Grant         1         Seward         18           Grant         1         Seward         18           Grant         1         Seward         18           Gr			Osage	40
Cowley         26         Ottawa         4           Crawford         6         Pawnee         11           Decatur         0         Phillips         2           Dickinson         16         Pottawatomie         34           Doniphan         6         Pratt         7           Douglas         139         Rawlins         1           Edwards         2         Reno         70           Elk         0         Republic         2           Elk         0         Republic         2           Ellis         11         Rice         6           Ellsworth         2         Riley         47           Finney         14         Rooks         5           Ford         15         Rush         1           Franklin         67         Russell         12           Geary         70         Saline         43           Gove         0         Scott         0           Grant         1         Seward         18           Gray         2         Shawnee         360           Greeley         2         Shawnee         360           G				
Decatur         0         Phillips         2           Dickinson         16         Pottawatomie         34           Doniphan         6         Pratt         7           Douglas         139         Rawlins         1           Edwards         2         Reno         70           Elk         0         Republic         2           Elk         0         Republic         2           Ellisworth         2         Riley         47           Finney         14         Rooks         5           Ford         15         Rush         1           Franklin         67         Russell         12           Geary         70         Saline         43           Gove         0         Scott         0           Graham         0         Sedgwick         798           Grant         1         Seward         18           Gray         2         Shawnee         360           Greeley         2         Sharmee         360           Greenwood         0         Sherman         1           Hamiton         3         Smith         1	Cowley		Ottawa	
Dickinson         16         Pottawatomie         34           Doniphan         6         Pratt         7           Douglas         139         Rawlins         1           Edwards         2         Reno         70           Elk         0         Republic         2           Ellis         11         Rice         6           Ellisworth         2         Rilley         47           Finney         14         Rooks         5           Ford         15         Rush         1           Franklin         67         Russell         12           Geary         70         Saline         43           Gove         0         Scott         0           Gove         0         Scott         0           Grant         1         Seward         18           Gray         2         Shawnee         360           Greeley         2         Sheridan         0           Greenwood         0         Sherman         1           Harrier         1         Stafford         4           Hamitton         3         Smith         1           H	Crawford		Pawnee	11
Dickinson         16         Pottawatomie         34           Doniphan         6         Pratt         7           Douglas         139         Rawlins         1           Edwards         2         Reno         70           Elk         0         Republic         2           Ellis         11         Rice         6           Ellisorth         2         Riley         47           Finney         14         Rooks         5           Ford         15         Rush         1           Franklin         67         Russell         12           Geary         70         Saline         43           Gove         0         Scott         0           Graham         0         Sedgwick         798           Grant         1         Seward         18           Gray         2         Shawnee         360           Greeley         2         Shawnee         360           Greenwood         0         Sherman         1           Hamitton         3         Smith         1           Hamitton         3         Smith         1           <	Decatur		Phillips	2
Doniphan         6         Pratt         7           Douglas         139         Rawlins         1           Edwards         2         Reno         770           Elk         0         Republic         2           Ellis         11         Rice         6           Ellisworth         2         Riley         47           Finney         14         Rooks         5           Ford         15         Rush         1           Franklin         67         Russell         12           Geary         70         Saline         43           Gove         0         Scott         0           Graham         0         Sedgwick         798           Grant         1         Seward         18           Gray         2         Shawnee         360           Greeley         2         Sheridan         0           Greeley         2         Sheridan         0           Greenwood         0         Sherman         1           Harper         1         Stafford         4           Harper         1         Stafford         4           Ha				34
Edwards         2         Reno         70           Elk         0         Republic         2           Ellis         11         Rice         6           Ellsworth         2         Riley         47           Finney         14         Rooks         5           Ford         15         Rush         1           Franklin         67         Russell         12           Geary         70         Saline         43           Gove         0         Scott         0           Graham         0         Sedgwick         798           Grant         1         Seward         18           Gray         2         Shawnee         360           Greeley         2         Sheridan         0           Greeley         2         Sheridan         0           Greeley         2         Sheridan         1           Greeley         2         Sheridan         0           Greeley         1         Stafford         4           Harper         1         Stafford         4           Harvey         11         Stafford         4           Has			Pratt	
Elk         0         Republic         2           Ellis         11         Rice         6           Ellsworth         2         Riley         47           Finney         14         Rooks         5           Ford         15         Rush         1           Franklin         67         Russell         12           Geary         70         Saline         43           Gove         0         Scott         0           Grand         0         Sedgwick         798           Grant         1         Seward         18           Gray         2         Shawnee         360           Greeley         2         Sheridan         0           Greenwood         0         Sherman         1           Hamilton         3         Smith         1           Harvey         1         Stafford         4           Harvey         11         Stanton         1           Haskell         0         Stevens         3           Hodgenan         0         Sumner         22           Jackson         21         Thomas         2           Jeffe			Rawlins	1
Elk         0         Republic         2           Ellis         11         Rice         6           Ellisworth         2         Riley         47           Finney         14         Rooks         5           Ford         15         Rush         1           Franklin         67         Russell         12           Geary         70         Saline         43           Gove         0         Scott         0           Graham         0         Sedgwick         798           Grant         1         Seward         18           Gray         2         Shawnee         360           Greeley         2         Sheridan         0           Greeley         2         Sheridan         0           Greenwood         0         Sherman         1           Hamilton         3         Smith         1           Harper         1         Stafford         4           Haryey         11         Stanton         1           Haskell         0         Stevens         3           Hodgeman         0         Sumner         22           Ja			Reno	70
Ellis         11         Rice         6           Ellsworth         2         Riley         47           Finney         14         Rooks         5           Ford         15         Rush         1           Frankin         67         Russell         12           Geary         70         Saline         43           Gove         0         Scott         0           Graham         0         Sedgwick         798           Grant         1         Seward         18           Gray         2         Shawnee         360           Greeley         2         Sheridan         0           Greenwood         0         Sherman         1           Hamilton         3         Smith         1           Harper         1         Stafford         4           Harvey         11         Stanton         1           Haskell         0         Stevens         3           Hodgeman         0         Sumner         22           Jefferson         7         Trego         0           Jewell         0         Wabaunsee         6           J			Republic	
Filsworth				6
Ford         15         Rush         1           Franklin         67         Russell         12           Geary         70         Saline         43           Gove         0         Scott         0           Graham         0         Sedgwick         798           Grant         1         Seward         18           Gray         2         Shawnee         360           Greeley         2         Sheridan         0           Greenwood         0         Sherman         1           Hamilton         3         Smith         1           Harper         1         Stafford         4           Harvey         11         Stanton         1           Haskell         0         Stevens         3           Hodgeman         0         Stevens         3           Hodgeman         0         Sumner         22           Jackson         21         Thomas         2           Jefferson         7         Trego         0           Jewell         0         Wabaunsee         6           Johnson         517         Wallace         0				
Franklin         67         Russell         12           Geary         70         Saline         43           Gove         0         Scott         0           Graham         0         Sedgwick         798           Grant         1         Seward         18           Gray         2         Shawnee         360           Greeley         2         Sheridan         0           Greenwood         0         Sherman         1           Hamilton         3         Smith         1           Harper         1         Stafford         4           Harvey         11         Stanton         1           Haskell         0         Stevens         3           Hodgeman         0         Sumner         22           Jackson         21         Thomas         2           Jefferson         7         Trego         0           Jewell         0         Wabaunsee         6           Johnson         517         Wallace         0           Kearny         0         Washington         1           Kingman         7         Wichita         0 <tr< td=""><td>•</td><td></td><td></td><td>5</td></tr<>	•			5
Geary         70         Saline         43           Gove         0         Scott         0           Graham         0         Sedgwick         798           Grant         1         Seward         18           Gray         2         Shawnee         360           Greeley         2         Sheridan         0           Greenwood         0         Sherman         1           Hamilton         3         Smith         1           Harper         1         Stafford         4           Harvey         11         Stanton         1           Haskell         0         Stevens         3           Hodgeman         0         Stevens         3           Hodgeman         0         Sumner         22           Jackson         21         Thomas         2           Jefferson         7         Trego         0           Jewell         0         Wabaunsee         6           Johnson         517         Wallace         0           Kearny         0         Washington         1           Kingman         7         Wichita         0			Rush	1
Gove         0         Scott         0           Graham         0         Sedgwick         798           Grant         1         Seward         18           Gray         2         Shawnee         360           Greeley         2         Sheridan         0           Greenwood         0         Sherman         1           Hamilton         3         Smith         1           Hamilton         3         Smith         1           Harper         1         Stafford         4           Harvey         11         Stanton         1           Haskell         0         Stevens         3           Hodgeman         0         Sumner         22           Jackson         21         Thomas         2           Jefferson         7         Trego         0           Jewell         0         Wabaunsee         6           Johnson         517         Wallace         0           Kearny         0         Washington         1           Kingman         7         Wichita         0           Kiowa         3         Wilson         1			Russell	12
Graham         0         Sedgwick         798           Grant         1         Seward         18           Gray         2         Shawnee         360           Greeley         2         Sheridan         0           Greenwood         0         Sherman         1           Hamilton         3         Smith         1           Harper         1         Stafford         4           Harvey         11         Stanton         1           Haskell         0         Stevens         3           Hodgeman         0         Stevens         3           Hodgeman         0         Sumner         22           Jackson         21         Thomas         2           Jefferson         7         Trego         0           Jewell         0         Wabaunsee         6           Johnson         517         Wallace         0           Kearny         0         Washington         1           Kingman         7         Wichita         0           Kiowa         3         Wilson         1           Lane         1         Woodson         1	•		Saline	43
Grant         1         Seward         18           Gray         2         Shawnee         360           Greeley         2         Sheridan         0           Greenwood         0         Sherman         1           Hamilton         3         Smith         1           Harper         1         Stafford         4           Harvey         11         Stanton         1           Haskell         0         Stevens         3           Hodgeman         0         Sumner         22           Jackson         21         Thomas         2           Jefferson         7         Trego         0           Jewell         0         Wabaunsee         6           Johnson         517         Wallace         0           Kearny         0         Washington         1           Kingman         7         Wichita         0           Kiowa         3         Wilson         1           Lane         1         Woodson         1           Lane         1         Wyandotte         422			Scott	0
Grant         1         Seward         18           Gray         2         Shawnee         360           Greeley         2         Sheridan         0           Greenwood         0         Sherman         1           Hamilton         3         Smith         1           Harper         1         Stafford         4           Harvey         11         Stanton         1           Haskell         0         Stevens         3           Hodgeman         0         Sumner         22           Jackson         21         Thomas         2           Jefferson         7         Trego         0           Jewell         0         Wabaunsee         6           Johnson         517         Wallace         0           Kearny         0         Washington         1           Kingman         7         Wichita         0           Kiowa         3         Wilson         1           Lane         1         Woodson         1           Lane         1         Wyandotte         422			Sedgwick	798
Greeley         2         Sheridan         0           Greenwood         0         Sherman         1           Hamilton         3         Smith         1           Harper         1         Stafford         4           Harvey         11         Stanton         1           Haskell         0         Stevens         3           Hodgeman         0         Sumner         22           Jackson         21         Thomas         2           Jefferson         7         Trego         0           Jewell         0         Wabaunsee         6           Johnson         517         Wallace         0           Kearny         0         Washington         1           Kingman         7         Wichita         0           Kiowa         3         Wilson         1           Labette         1         Woodson         1           Lane         1         Wyandotte         422				18
Greenwood         0         Sherman         1           Hamilton         3         Smith         1           Harper         1         Stafford         4           Harvey         11         Stanton         1           Haskell         0         Stevens         3           Hodgeman         0         Sumner         22           Jackson         21         Thomas         2           Jefferson         7         Trego         0           Jewell         0         Wabaunsee         6           Johnson         517         Wallace         0           Kearny         0         Washington         1           Kingman         7         Wichita         0           Kiowa         3         Wilson         1           Labette         1         Woodson         1           Lane         1         Wyandotte         422           Leavenworth         166         Wyandotte         422			Shawnee	360
Hamilton         3         Smith         1           Harper         1         Stafford         4           Harvey         11         Stanton         1           Haskell         0         Stevens         3           Hodgeman         0         Sumner         22           Jackson         21         Thomas         2           Jefferson         7         Trego         0           Jewell         0         Wabaunsee         6           Johnson         517         Wallace         0           Kearny         0         Washington         1           Kingman         7         Wichita         0           Kiowa         3         Wilson         1           Labette         1         Woodson         1           Lane         1         Wyandotte         422           Leavenworth         166         Wyandotte         422	•		Sheridan	0
Harper       1       Stafford       4         Harvey       11       Stanton       1         Haskell       0       Stevens       3         Hodgeman       0       Sumner       22         Jackson       21       Thomas       2         Jefferson       7       Trego       0         Jewell       0       Wabaunsee       6         Johnson       517       Wallace       0         Kearny       0       Washington       1         Kingman       7       Wichita       0         Kiowa       3       Wilson       1         Labette       1       Woodson       1         Lane       1       Wyandotte       422         Lincoln       2			Sherman	1
Harvey       11       Stanton       1         Haskell       0       Stevens       3         Hodgeman       0       Sumner       22         Jackson       21       Thomas       2         Jefferson       7       Trego       0         Jewell       0       Wabaunsee       6         Johnson       517       Wallace       0         Kearny       0       Washington       1         Kingman       7       Wichita       0         Kiowa       3       Wilson       1         Labette       1       Woodson       1         Lane       1       Wyandotte       422         Leavenworth       166       166			Smith	1
Haskell       0       Stevens       3         Hodgeman       0       Sumner       22         Jackson       21       Thomas       2         Jefferson       7       Trego       0         Jewell       0       Wabaunsee       6         Johnson       517       Wallace       0         Kearny       0       Washington       1         Kingman       7       Wichita       0         Kiowa       3       Wilson       1         Labette       1       Woodson       1         Lane       1       Wyandotte       422         Lincoln       2			Stafford	4
Hodgeman         0         Sumner         22           Jackson         21         Thomas         2           Jefferson         7         Trego         0           Jewell         0         Wabaunsee         6           Johnson         517         Wallace         0           Kearny         0         Washington         1           Kingman         7         Wichita         0           Kiowa         3         Wilson         1           Labette         1         Woodson         1           Lane         1         Wyandotte         422           Lincoln         2         422	•		Stanton	1
Jackson         21         Thomas         2           Jefferson         7         Trego         0           Jewell         0         Wabaunsee         6           Johnson         517         Wallace         0           Kearny         0         Washington         1           Kingman         7         Wichita         0           Kiowa         3         Wilson         1           Labette         1         Woodson         1           Lane         1         Wyandotte         422           Lincoln         2         422			Stevens	
Jefferson         7         Trego         0           Jewell         0         Wabaunsee         6           Johnson         517         Wallace         0           Kearny         0         Washington         1           Kingman         7         Wichita         0           Kiowa         3         Wilson         1           Labette         1         Woodson         1           Lane         1         Wyandotte         422           Lincoln         2         422			Sumner	22
Jewell         0         Wabaunsee         6           Johnson         517         Wallace         0           Kearny         0         Washington         1           Kingman         7         Wichita         0           Kiowa         3         Wilson         1           Labette         1         Woodson         1           Lane         1         Wyandotte         422           Lincoln         2         2			Thomas	2
Johnson         517         Wallace         0           Kearny         0         Washington         1           Kingman         7         Wichita         0           Kiowa         3         Wilson         1           Labette         1         Woodson         1           Lane         1         Wyandotte         422           Lincoln         2         422			Trego	0
Kearny         0         Washington         1           Kingman         7         Wichita         0           Kiowa         3         Wilson         1           Labette         1         Woodson         1           Lane         1         Wyandotte         422           Leavenworth         166         422			Wabaunsee	6
Kingman         7         Wichita         0           Kiowa         3         Wilson         1           Labette         1         Woodson         1           Lane         1         Wyandotte         422           Leavenworth         166         422			Wallace	0
Kiowa       3       Wilson       1         Labette       1       Woodson       1         Lane       1       Wyandotte       422         Leavenworth       166       422         Lincoln       2       2				1
Labette 1 Woodson 1 Lane 1 Wyandotte 422 Leavenworth 166				
Lane 1 Wyandotte 422 Leavenworth 166 Lincoln 2				
Leavenworth 166			Woodson	1
Lincoln 2			Wyandotte	422
Lincoln 2 Linn 1 Totals: 3,405			•	
Linn 1 10tais. 3,403			Totals.	3 405
	Linn	1	Iutais.	3,403

<sup>\*</sup>Information provided by the Kansas Office of Judicial Administration.

#### **STALKING**

K.S.A. 21-3438

Stalking is unlike any other person crime not only in its general characteristics, but also in the impact it has on the daily lives of victims. Many people do not take the crime of stalking seriously, while others blame the victim. Stalking is an exercise of control and power over another individual or group. The variation in stalking behavior ranges from hang-up phone calls to more direct threats toward a victim. The likelihood of injury increases when the stalking behavior escalates over time.

Stalking is defined in K.S.A. 21-3438 as "an intentional, malicious and repeated following or harassment of another person and making a credible threat with the intent to place such person in reasonable fear for such person's safety."

# Stalking violations (K.S.A. 21-3438) Reported to Law Enforcement by County 2005

County	Reported violations	County	Reported violations
Allen	1	McPherson	2
Anderson	2	Marion	4
Atchison	1	Marshall	1
Barber	0	Meade	0
Barton*	0	Miami	0
Bourbon	2	Mitchell	0
Brown	0	Montgomery	7
Butler	4	Morris	0
Chase	0	Morton	1
Chautauqua	0	Nemaha	1
Cherokee	2	Neosho	7
Cheyenne	0	Ness	NR
Clark	0	Norton	0
Clay	0	Osage	1
Cloud	0	Osborne	0
Coffey	0	Ottawa	2
Comanche	0	Pawnee	2
Cowley	9	Phillips	0
Crawford	13	Pottawatomie	3
Decatur	0	Pratt	2
Dickinson	0	Rawlins	0
Doniphan	0	Reno	11
Douglas	10	Republic	0
Edwards	0	Rice	10
Elk	4	Riley	5
Ellis	3	Rooks	0
Ellsworth	1	Rush	0
Finney	7	Russell	0
Ford	2	Saline	7
Franklin	9	Scott	0
Geary	5	Sedgwick	50
Gove	0	Seward	3
Graham	0	Shawnee*	2
Grant	0	Sheridan	0
Gray	0	Sherman	0
Greeley	1	Smith	3
Greenwood	1	Stafford	0
Hamilton	0	Stanton	0
Harper	0	Stevens	0
Harvey	3	Sumner	7
Haskell	0	Thomas	1
Hodgeman	0	Trego	0
Jackson	7	Wabaunsee	2
Jefferson	3	Wallace	0
Jewell	NR	Washington	0
Johnson*	7	Wichita	0
Kearny	2	Wilson	1
Kingman	5	Woodson	0
Kiowa	0	Wyandotte	1
Labette	1	Total	050
Lane	0	Total	253
Leavenworth	9	* 0	sition minding from Occupted at 1.1
Lincoln	2	" Some larger	cities missing from County's data
Linn	1		
Logan	0		
Lyon	0	4.4	



#### K.S.A. 21-3502

The Kansas statutory definition of rape is accepted and interpreted by all law enforcement agencies across the state. The statute does not distinguish the gender of a rape victim, therefore, rapes involving both male and female victims were reported by agencies.

#### K.S.A. 21-3502, (a) Rape is:

- (1) Sexual intercourse with a person who does not consent to the sexual intercourse under any of the following circumstances:
  - (A) When the victim is overcome by force or fear;
  - (B) When the victim is unconscious or physically powerless; or
  - (C) When the victim is incapable of giving consent because of mental deficiency or disease, or when the victim is incapable of giving consent because of the effect of any alcoholic liquor, narcotic drug or other substance, which condition was known by the offender or was reasonably apparent to the offender; or
- (2) Sexual intercourse with a child who is under 14 years of age.
- (3) Sexual intercourse with a victim when the victim's consent was obtained through a knowing misrepresentation made by the offender that the sexual intercourse was medically or therapeutically necessary procedure; or
- (4) Sexual intercourse with a victim when the victim's consent was obtained through a knowing misrepresentation made by the offender that the sexual intercourse was a legally required procedure within the scope of the offender's authority.

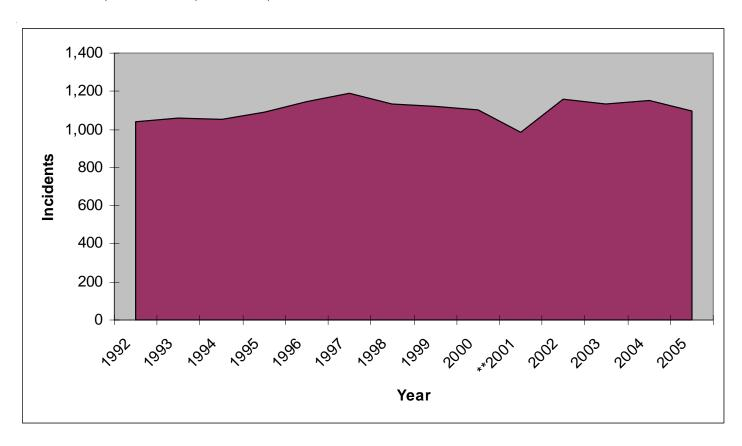
The number of rapes reported to Kansas law enforcement decreased 4.7 percent in 2005 from the number reported in 2004. Since 1995 the number of rapes reported to law enforcement has increased 1.01 percent. During 2005, approximately 24.0 percent of all reported rape offenders in Kansas were arrested, compared to 21.3 percent that were reported as arrested for the same time period in 2004. This is a very small portion of rape offenders when one considers that approximately 74 percent of the offenders were known to the victim.

Of the rape incidents reported to law enforcement agencies, the rape victim is usually a white female between the ages of 15 and 24. The rape offender is most often a white male between the ages of 15 and 24. The crime of rape most frequently occurs during the weekend. Most rapes occur between the hours of midnight and 2:00 a.m. More than 52 percent of all rape offenders are reported to be under the influence of alcohol and/or drugs during the commission of the crime. This is a significant increase from 32 percent last year.


Kansas Rape Trend 1992 - 2005

Year	Number	Percent Of Change	Rate of Incidents Per / 1,000 Population
1992	1,043	-7.0%	0.41
1993	1,059	1.5%	0.41
1994	1,055	-0.4%	0.41
1995	1,088	3.1%	0.42
1996	1,146	5.3%	0.44
1997	1,192	4.0%	0.45
1998	1,136	-4.7%	0.43
1999	1,122	-1.2%	0.42
2000	1,100	-2.0%	0.41
**2001	988	-10.2%	0.36
2002	1,157	17.1%	0.43
2003	1,133	-2.1%	0.42
2004	1,153	1.8%	0.43
2005	1,099	-4.7%	0.40

<sup>\*\*</sup>Not all agencies reported in this category. No information was received from Lawrence Police Department, Kansas City Police Department, or the Topeka Police Department in 2001.







These crime clocks should be viewed with care. Being the most aggregate representation of crime data, it is designed to convey the annual crime experience by showing the relative frequency of occurrence of crime incident. This mode of display should not be taken to imply a regularity in the commission of these incidents; rather, it represents the annual ratio of crime to fixed time intervals.

	2005				2005 Rate						
	Estimated	Number of	Reported Inc	idents	Per / 1,000			Num	ber of Reporte		
Reporting Agency	Population*	2003	2004	2005	Population	2003	Arrest %	2004	Arrest %	2005	Arrest %
Allen County											
Sheriff	4,710	1	NR	0	0.0	0	0.0%	NR	NR	0	NA
Humboldt Pd**	1,947	1	0	1	0.5	0	0.0%	0	NA	0	0%
Iola Pd	6,103	4	NR	2	0.3	1	25.0%	NR	NR	1	50%
Moran Pd	550	0	NR	0	0.0	0	NA	NR	NR	0	NA
<b>County Total</b>	13,310	6	0	3	0.2	1	16.7%	0	NA	1	33%
Anderson County											
Sheriff	4,270	1	0	0	0.0	1	100.0%	0	NA	0	NA
Garnett Pd	3,374	0	2	0	0.0	0	NA	1	50.0%	0	NA
Colony Pd	392	0	0	0	0.0	0	NA	0	0.0%	0	NA
Kincaid Pd (183)		0	NR	NR	NR	0	NR	NR	NR	NR	NR
<b>County Total</b>	8,036	1	2	0	0.0	1	100.0%	1	50.0%	0	NA
Atchison County											
Sheriff	6,686	2	2	1	0.1	0	0.0%	0	0.0%	1	100%
Atchison Pd	10,219	1	7	2	0.2	0	0.0%	2	28.6%	0	0%
<b>County Total</b>	16,905	3	9	3	0.2	0	0.0%	2	22.2%	1	33%
Barber County											
Sheriff	1,985	0	0	0	0.0	0	NA	0	NA	0	NA
Kiowa Pd	982	0	1	0	0.0	0	NA	0	0.0%	0	NA
Medicine Lodge Pd (2049)		NR	NR	NR	NR	NR	NR	NR	NR	NR	NR
<b>County Total</b>	2,967	0	1	0	0.0	0	NA	0	0.0%	0	NA
Barton County											
Sheriff**	6,473	4	3	1	0.2	0	0.0%	3	100.0%	0	0%
Ellinwood Pd (2079)	.,	0	0	NR	NR	0	0.0%	0	NA	NR	NR
Great Bend Pd**	14,901	7	NR	11	0.7	2	28.6%	NR	NR	2	18%
Hoisington Pd**	2,979	0	2	0	0.0	0	0.0%	2	100.0%	0	NA
Claflin Pd (685)		0	0	NR	NR	0	0.0%	0	NA	NR	NR
Pawnee Rock Pd (342)		0	NR	NR	NR	0	0.0%	NR	NR	NR	NR
County Total	24,353	11	5	12	0.5	2	18.2%	5	100.0%	2	17%
<b>Bourbon County</b>											
Sheriff	7,042	1	1	3	0.4	0	0.0%	0	0.0%	0	0%
Fort Scott Pd #	8,075	4	3	4	0.5	0	0.0%	0	0.0%	0	0%
<b>County Total</b>	15,117	5	4	7	0.5	0	0.0%	0	0.0%	0	0%
Brown County											
Sheriff	5,490	0	3	0	0.0	0	NA	1	33.3%	0	NA
Hiawatha Pd	3,298	1	2	1	0.3	1	100.0%	0	0.0%	0	0%
Horton Pd	1,875	0	4	3	1.6	0	NA	0	0.0%	0	0%
Iowa Tribal Pd#	146	NR	0	0	0.0	NR	NA	0	NA	0	NA
Kickapoo Tribal Pd (4419)		NR	NR	NR	NR	NR	NR	NR	NR	NR	NR
County Total	10,809	1	9	4	0.4	1	100.0%	1	11.1%	0	0%

	2005				2005 Rate						
	Estimated	Number of I	Reported Inc	idents	Per / 1,000			Num	ber of Reporte	ed Arrests	
Reporting Agency	Population*	2003	2004	2005	Population	2003	Arrest %	2004	Arrest %	2005	Arrest %
<b>Butler County</b>											
Sheriff	25,354	3	4	7	0.3	0	0.0%	0	0.0%	3	43%
Augusta Pd	8,589	8	3	4	0.5	0	0.0%	0	0.0%	0	0%
El Dorado Pd	12,760	10	4	5	0.4	4	40.0%	3	75.0%	3	60%
Towanda Pd	1,347	1	0	0	0.0	1	100.0%	0	NA	0	NA
Andover Pd	8,646	0	1	3	0.3	0	NA	0	0.0%	0	0%
Rose Hill Pd	3,870	2	7	0	0.0	1	50.0%	1	14.3%	0	NA
Leon Pd #	648	0	0	0	0.0	0	NA	0	NA	0	NA
Benton Pd	820	0	0	0	0.0	0	NA	0	NA	0	NA
County Total	62,034	24	19	19	0.3	6	25.0%	4	21.1%	6	32%
Chase County											
Sheriff	3,078	1	2	0	0.0	0	0.0%	2	100.0%	0	NA
County Total	3,078	1	2	0	0.0	0	0.0%	2	100.0%	0	NA
Chatauqua County											
Sheriff	2,214	1	3	0	0.0	1	100.0%	1	33.3%	0	NA
Sedan Pd #	1,293	1	0	1	0.8	0	0.0%	0	NA	1	100%
Cedarvale Pd #	685	0	NR	0	0.0	0	NA	NR	NR	0	NA
County Total	4,192	2	3	1	0.2	1	50.0%	1	33.3%	1	100%
<b>Cherokee County</b>											
Sheriff #	10,347	1	1	2	0.2	0	0.0%	0	0.0%	0	0%
Columbus Pd	3,322	2	2	0	0.0	0	0.0%	0	0.0%	0	NA
Galena Pd	3,221	1	0	3	0.9	0	0.0%	0	NA	1	33%
Baxter Springs Pd	4,361	3	0	6	1.4	1	33.3%	0	NA	0	0%
Weir Pd	773	0	0	0	0.0	0	NA	0	NA	0	NA
County Total	22,024	7	3	11	0.5	1	14.3%	0	0.0%	1	9%
<b>Cheyenne County</b>											
Sheriff	1,589	0	0	0	0.0	0	NA	0	NA	0	NA
St. Francis Pd	1,400	0	0	0	0.0	0	NA	0	NA	0	NA
County Total	2,989	0	0	0	0.0	0	NA	0	NA	0	NA
Clark County											
Sheriff	2,351	0	0	0	0.0	0	NA	0	NA	0	NA
County Total	2,351	0	0	0	0.0	0	NA	0	NA	0	NA
Clay County											
Sheriff	3,359	1	4	2	0.6	1	100.0%	2	50.0%	1	50%
Clay Center Pd	4,396	2	2	5	1.1	2	100.0%	0	0.0%	3	60%
Wakefield Pd	871	0	0	0	0.0	0	NA	0	NA	0	NA
County Total	8,626	3	6	7	0.8	3	100.0%	2	33.3%	4	57%

	2005				2005 Rate						
	Estimated	Number of I	Reported Inc	idents	Per / 1,000			Num	ber of Reporte	ed Arrests	
Reporting Agency	Population*	2003	2004	2005	Population	2003	Arrest %	2004	Arrest %	2005	Arrest %
Cloud County											
Sheriff	4,402	0	1	0	0.0	0	NA	1	100.0%	0	NA
Concordia Pd	5,410	3	2	3	0.6	1	33.3%	0	0.0%	1	33%
County Total	9,812	3	3	3	0.3	1	33.3%	1	33.3%	1	33%
<b>Coffey County</b>											
Sheriff	3,927	1	0	5	1.3	1	100.0%	0	NA	1	20%
Burlington Pd #	2,744	1	1	0	0.0	0	0.0%	1	100.0%	0	NA
Lebo Marshall	963	0	0	0	0.0	0	NA	0	NA	0	NA
Waverly Pd (567)		0	0	NR	NR	0	NA	0	NA	NR	NR
Leroy Pd	587	0	NR	0	0.0	0	NA	NR	NR	0	NA
County Total	8,221	2	1	5	0.6	1	50.0%	1	100.0%	1	20%
<b>Commanche County</b>											
Sheriff (608)		NR	NR	NR	NR	NR	NR	NR	NR	NR	NR
Coldwater Pd	766	NR	NR		0.0	NR	NR	NR	NR	0	NA
Protection Pd (535)		NR	NR	NR	NR	NR	NR	NR	NR	NR	NR
County Total	766	0	NR	0	0.0	0	NR	NR	NR	0	NA
<b>Cowley County</b>											
Sheriff	10,711	4	3	4	0.4	0	0.0%	0	0.0%	0	0%
Arkansas City Pd	11,792	12	6	10	0.8	5	41.7%	0	0.0%	5	50%
Winfield Pd	12,045	10	10	4	0.3	2	20.0%	3	30.0%	1	25%
Burden Pd #	561	1	1	0	0.0	0	0.0%	0	0.0%	0	NA
Udall Pd #	783	1	0	0	0.0	0	0.0%	0	NA	0	NA
County Total	35,892	28	20	18	0.5	7	25.0%	3	15.0%	6	33%
Crawford County											
Sheriff	10,012	2	2	5	0.5	0	0.0%	1	50.0%	1	20%
Pittsburg Pd	19,216	21	16	21	1.1	3	14.3%	1	6.3%	0	0%
Arma Pd	1,499	0	0	0	0.0	0	NA	0	NA	0	NA
Girard Pd	2,696	2	0	1	0.4	0	0.0%	0	NA	0	0%
Frontenac Pd	3,089	1	0	0	0.0	0	0.0%	0	NA	0	NA
Cherokee Pd (717)		0	NR	NR	NR	0	NA	NR	NR	NR	NR
Pittsburg State University Pd	N/A	0	0	1	NR	0	NA	0	NA	0	0%
Arcadia Pd #	386	0	NR	0	0.0	0	NA	NR	NR	0	NA
Mulberry Pd	573	0	0	0	0.0	0	NA	0	NA	0	NA
County Total	37,471	26	18	28	0.7	3	11.5%	2	11.1%	1	4%
Decatur County											
Sheriff	1,417	1	0	0	0.0	1	100.0%	0	NA	0	NA
Oberlin Pd	1,868	1	0	0	0.0	1	100.0%	0	NA	0	NA
County Total	3,285	2	0	0	0.0	2	100.0%	0	NA	0	NA

	2005				2005 Rate						
	Estimated	Number of F	Reported Inc	idents	Per / 1,000			Num	ber of Reporte	ed Arrests	
Reporting Agency	Population*	2003	2004	2005	Population	2003	Arrest %	2004	Arrest %	2005	Arrest %
Dialringon Country											
<b>Dickinson County</b> Sheriff	7,877	3	7	2	0.3	0	0.0%	3	42.9%	0	0%
Abilene Pd	6,418	0	4	3	0.5	0	0.0% NA	2	50.0%	0	0%
Herington Pd	2,477	0	1	0	0.0	0	NA NA	0	0.0%	0	NA
Chapman Pd	1,243	0	1	0	0.0	0	NA NA	1	100.0%	0	NA NA
Enterprise Pd #	816	0	NR	0	0.0	0	NA NA	NR	NR	0	NA NA
Hope Pd	365	0	NR	0	0.0	0	NA NA	NR	NR	0	NA NA
County Total	19,196	3	13	5	0.3	0	0.0%	6	46.2%	0	0%
County Iotal	19,190	3	13	3	0.3	U	0.0 /0	U	40.2 /0	U	0 / 0
Doniphan County											
Sheriff	3,560	0	3	1	0.3	0	NA	0	0.0%	0	0%
Elwood Pd	1,205	3	0	0	0.0	0	0.0%	0	NA	0	NA
Troy Pd	1,027	0	0	0	0.0	0	NA	0	NA	0	NA
Wathena Pd	1,332	2	0	0	0.0	1	50.0%	0	NA	0	NA
Highland Pd #	965	0	0	0	0.0	0	NA	0	NA	0	NA
County Total	8,089	5	3	1	0.1	1	20.0%	0	0.0%	0	0%
<b>Douglas County</b>											
Sheriff	12,171	5	6	1	0.1	0	0.0%	0	0.0%	2	100%
Lawrence Pd	82,148	47	48	34	0.4	10	21.3%	8	16.7%	4	12%
Kansas University Pd	N/A	1	4	0	NA	0	0.0%	0	0.0%	0	NA
Baldwin City Pd	3,676	2	1	0	0.0	0	0.0%	0	0.0%	0	NA
Eudora Pd	5,136	3	1	0	0.0	1	33.3%	0	0.0%	0	NA
County Total	103,131	58	60	35	0.3	11	19.0%	8	13.3%	6	17%
<b>Edwards County</b>											
Sheriff	1,277	0	1	0	0.0	0	NA	1	100.0%	0	NA
Kinsley Pd (1564)	-,	1	NR	NR	NR	0	0.0%	NR	NR	NR	NR
Lewis Pd #	478	NR	NR	0	0.0	NR	NR	NR	NR	0	NA
County Total	1,755	1	1	0	0.0	0	0.0%	1	100.0%	0	NA
Elk County											
Sheriff	3,127	0	2	2	0.6	0	NA	0	0.0%	0	0%
County Total	3,127	0	2	2	0.6	0	NA	0	0.0%	0	0%
Ellis County	4.000	2	0	2	0.5	0	0.00/	0	37.4	0	00/
Sheriff	4,228	2	0	2	0.5	0	0.0%	0	NA	0	0%
Hays Pd	19,908	2	3	4	0.2	0	0.0%	0	0.0%	1	25%
Ellis Pd	1,836	0	0	1	0.5	0	NA	0	NA	1	100%
Victoria Pd (1179)		0	NR	NR	NR	0	NA	NR	NR	NR	NR
Fort Hays State University Pd	N/A	0	0	0	NA	0	NA	0	NA	0	NA
County Total	25,972	4	3	7	0.3	0	0.0%	0	0.0%	2	29%

	2005				2005 Rate						
	Estimated	Number of I	Reported Inc	idents	Per / 1,000			Num	ber of Reporte	ed Arrests	
Reporting Agency	Population*	2003	2004	2005	Population	2003	Arrest %	2004	Arrest %	2005	Arrest %
Ellsworth County											
Sheriff	1,730	3	1	2	1.2	1	33.3%	0	0.0%	0	0%
Ellsworth Pd	2,893	1	1	0	0.0	0	0.0%	1	100.0%	0	NA
Wilson Pd #	769	0	0	0	0.0	0	NA	0	NA	0	NA
Kanoplis Pd #	524	0	NR	0	0.0	0	NA	NR	NR	0	NA
Holyrood Pd (455)		NR	NR	NR	NR	NR	NR	NR	NR	NR	NR
County Total	5,916	4	2	2	0.3	1	25.0%	1	50.0%	0	0%
<b>Finney County</b>											
Sheriff	10,049	9	3	9	0.9	2	22.2%	0	0.0%	6	67%
Garden City Pd	27,404	25	20	27	1.0	8	32.0%	4	20.0%	5	19%
Holcomb Pd	1,950	0	0	0	0.0	0	NA	0	NA	0	NA
County Total	39,403	34	23	36	0.9	10	29.4%	4	17.4%	11	31%
Ford County											
Sheriff	5,969	1	1	0	0.0	0	0.0%	1	100.0%	0	NA
Dodge City Pd	25,849	9	25	14	0.5	0	0.0%	2	8.0%	0	0%
Bucklin Pd (724)		0	NR	NR	NR	0	NA	NR	NR	NR	NR
Spearville Pd (848)		0	NR	NR	NR	0	NA	NR	NR	NR	NR
County Total	31,818	10	26	14	0.4	0	0.0%	3	11.5%	0	0%
Franklin County											
Sheriff	11,458	1	7	4	0.3	1	100.0%	3	42.9%	2	50%
Ottawa Pd	12,541	5	15	11	0.9	0	0.0%	2	13.3%	4	36%
Wellsville Pd	1,621	0	0	0	0.0	0	NA	0	NA	0	NA
Richmond Pd	516	0	0	0	0.0	0	NA	0	NA	0	NA
County Total	26,136	6	22	15	0.6	1	16.7%	5	22.7%	6	40%
Geary County											
Sheriff	7,258	1	0	0	0.0	0	0.0%	0	NA	0	NA
Junction City Pd	16,862	10	12	14	0.8	3	30.0%	0	0.0%	1	7%
Grandview Plaza Pd	1,075	0	0	0	0.0	0	NA	0	NA	0	NA
County Total	25,195	11	12	14	0.6	3	27.3%	0	0.0%	1	7%
<b>Gove County</b>											
Sheriff	1,978	0	0	0	0.0	0	NA	0	NA	0	NA
Quinter Pd (877)		0	NR	NR	NR	0	NA	NR	NR	NR	NR
County Total	1,978	0	0	0	0.0	0	NA	0	NA	0	NA
Graham County											
Sheriff	1,280	0	0	0	0.0	0	NA	0	NA	0	NA
Hill City Pd	1,474	2	NR	1	0.7	1	50.0%	NR	NR	0	0%
County Total	2,754	2	0	1	0.4	1	50.0%	0	NA	0	0%

	2005				2005 Rate						
	Estimated		Reported Inc		Per / 1,000				ber of Reporte		
Reporting Agency	Population*	2003	2004	2005	Population	2003	Arrest %	2004	Arrest %	2005	Arrest %
<b>Grant County</b>											
Sheriff	1,923	0	0	0	0.0	0	NA	0	NA	0	NA
Ulysses Pd	5,788	1	2	1	0.2	0	0.0%	1	50.0%	0	0%
County Total	7,711	1	2	1	0.1	0	0.0%	1	50.0%	0	0%
<b>Gray County</b>											
Sheriff #	3,956	0	0	1	0.3	0	NA	0	NA	0	0%
Cimarron Pd (2044)		0	0	NR	NR	0	NA	0	NA	NR	NR
County Total	3,956	0	0	1	0.3	0	NA	0	NA	0	0%
<b>Greeley County</b>											
Sheriff	1,420	0	0	0	0.0	0	NA	0	NA	0	NA
County Total	1,420	0	0	0	0.0	0	NA	0	NA	0	NA
<b>Greenwood County</b>											
Sheriff	7,563	0	1	0	0.0	0	NA	0	0.0%	0	NA
County Total	7,563	0	1	0	0.0	0	NA	0	0.0%	0	NA
<b>Hamilton County</b>											
Sheriff	2,663	1	2	0	0.0	0	0.0%	1	50.0%	0	NA
County Total	2,663	1	2	0	0.0	0	0.0%	1	50.0%	0	NA
Harper County											
Sheriff	1,810	0	0	0	0.0	0	NA	0	NA	0	NA
Anthony Pd	2,315	0	0	2	0.9	0	NA	0	NA	1	50%
Attica Pd	618	0	NR	0	0.0	0	NA	NR	NR	0	NA
Harper Pd	1,516	0	0	0	0.0	0	NA	0	NA	0	NA
County Total	6,259	0	0	2	0.3	0	NA	0	NA	1	50%
Harvey County											
Sheriff	5,897	0	2	1	0.2	0	NA	1	50.0%	0	0%
Newton Pd	18,215	10	8	12	0.7	0	0.0%	1	12.5%	1	8%
Hesston Pd	3,637	0	1	1	0.3	0	NA	0	0.0%	0	0%
Halstead Pd	1,907	0	0	0	0.0	0	NA	0	NA	0	NA
Sedgwick Pd #	1,427	0	0	0	0.0	0	NA	0	NA	0	NA
Burrton Pd	922	0	0	0	0.0	0	NA	0	NA	0	NA
North Newton Pd	1,579	0	0	0	0.0	0	NA	0	NA	0	NA
Walton Pd	298	0	NR	0	0.0	0	NA	NR	NR	0	NA
County Total	33,882	10	11	14	0.4	0	0.0%	2	18.2%	1	7%
Haskell County	4.00 -				0.7		0.004		100.00		1000/
Sheriff	4,286	1	1	2	0.5	0	0.0%	1	100.0%	2	100%
County Total	4,286	1	1	2	0.5	0	0.0%	1	100.0%	2	100%

	2005			2005 Rate							
	Estimated	Number of F	Reported Inc	idents	Per / 1,000			Num	ber of Reporte	ed Arrests	
Reporting Agency	Population*	2003	2004	2005	Population	2003	Arrest %	2004	Arrest %	2005	Arrest %
Hodgeman County											
Sheriff	2,096	1	0	1	0.5	1	100.0%	0	NA	0	0%
County Total	2,096	1	0	1	0.5	1	100.0%	0	NA	0	0%
Jackson County											
Sheriff	7,459	2	2	2	0.3	2	100.0%	0	0.0%	0	0%
Holton Pd	3,356	0	0	1	0.3	0	NA	0	NA	1	100%
Denison Pd #	228	0	NR	0	0.0	0	NA	NR	NR	0	NA
Hoyt Pd #	589	0	0	0	0.0	0	NA	0	NA	0	NA
Mayetta Pd #	343	0	0	0	0.0	0	NA	0	NA	0	NA
Potawatomi Tribal PD	1,238	NR	0	0	0.0	NR	NR	0	NA	0	NA
County Total	13,213	2	2	3	0.2	2	100.0%	0	0.0%	1	33%
•	,										
Jefferson	12.002	7	4	4	0.2	_	71 40/	2	50.00/	0	00/
Sheriff	12,983	7	4	4	0.3	5	71.4%	2	50.0%	0	0%
Valley Falls Pd	1,213	0	0	0	0.0	0	NA	0	NA	0	NA
Meriden Pd	700	0	0	0	0.0	0	NA	0	NA	0	NA
McLouth Pd	855	0	0	0	0.0	0	NA	0	NA	0	NA
Nortonville Pd (602)	4.450	0	NR	NR	NR	0	NA	NR	NR	NR	NR
Oskaloosa Pd	1,152	0	0	0	0.0	0	NA	0	NA	0	NA
Winchester Pd	577	0	0	0	0.0	0	NA	0	NA	0	NA
Perry Pd	887	0	NR	0	0.0	0	NA	NR	NR	0	NA
County Total	18,367	7	4	4	0.2	5	71.4%	2	50.0%	0	0%
Jewell County											
Sheriff (3433)		NR	NR	NR	NR	NR	NR	NR	NR	NR	NR
<b>County Total</b>	0	NR	NR	NR	NR	NR	NA	NR	NR	NR	NR
Johnson County											
Sheriff**	21,676	5	0	1	0.0	0	0.0%	0	NA	0	0%
Fairway Pd	3,862	0	0	0	0.0	0	NA	0	NA	0	NA
Leawood Pd**	29,603	2	0	5	0.2	0	0.0%	0	NA	1	20%
Merriam Pd	10,810	8	9	8	0.7	2	25.0%	0	0.0%	2	25%
Mission Pd	9,805	5	1	2	0.2	0	0.0%	0	0.0%	0	0%
Olathe Pd**	108,754	37	43	45	0.4	38	102.7%	13	30.2%	11	24%
Overland Park Pd**	163,274	29	41	30	0.2	6	20.7%	9	22.0%	12	40%
Prairie Village Pd	21,583	0	3	1	0.0	0	NA	1	33.3%	0	0%
Roeland Park Pd	7,020	0	0	1	0.1	0	NA	0	NA	0	0%
Shawnee Pd	56,367	16	15	10	0.2	1	6.3%	2	13.3%	2	20%
Lenexa Pd**	42,758	5	NR	9	0.2	4	80.0%	NR	NR	5	56%
Gardner Pd	12,980	9	7	8	0.6	1	11.1%	0	0.0%	0	0%
Mission Hills Pd	3,536	0	0	0	0.0	0	NA	0	NA	0	NA
Spring Hill Pd	3,436	0	0	0	0.0	0	NA NA	0	NA	0	NA
Westwood	2,021	0	0	0	0.0	0	NA	0	NA	0	NA
County Total	497,485	116	119	120	0.2	52	44.8%	25	21.0%	33	28%
	.,,,,,,,				v. <u>-</u>	-					-0,0

	2005										
	Estimated		-		Per / 1,000				ber of Report		
Reporting Agency	Population*	2003	2004	2005	Population	2003	Arrest %	2004	Arrest %	2005	Arrest %
Kearney County											
Sheriff	4,530	4	5	4	0.9	0	0.0%	0	0.0%	1	25%
County Total	4,530	4	5	4	0.9	0	0.0%	0	0.0%	1	25%
Kingman County											
Sheriff	4,591	1	3	1	0.2	0	0.0%	0	0.0%	2	100%
Kingman Pd	3,286	0	4	0	0.0	0	NA	1	25.0%	0	NA
Norwich Pd	541	0	0	0	0.0	0	NA	0	NA	0	NA
<b>County Total</b>	8,418	1	7	1	0.1	0	0.0%	1	14.3%	2	200%
Kiowa County											
Sheriff	3,094	0	2	2	0.6	0	NA	0	0.0%	1	50%
County Total	3,094	0	2	2	0.6	0	NA	0	0.0%	1	50%
County Total	2,051	v	-	-	0.0	v	1111	v	0.0 / 0	•	2070
Labette County											
Sheriff	6,689	5	3	1	0.1	1	20.0%	0	0.0%	0	0%
Parsons Pd	11,329	1	0	5	0.4	0	0.0%	0	NA	2	40%
Oswego Pd	2,009	0	0	0	0.0	0	NA	0	NA	0	NA
Chetopa Pd	1,241	1	0	0	0.0	0	0.0%	0	NA	0	NA
Altamont Pd	1,076	0	2	0	0.0	0	NA	1	50.0%	0	NA
County Total	22,344	7	5	6	0.3	1	14.3%	1	20.0%	2	33%
Lane County											
Sheriff	1,957	0	0	1	0.5	0	NA	0	NA	0	0%
County Total	1,957	0	0	1	0.5	0	NA	0	NA	0	0%
Leavenworth County											
Sheriff	20,505	2	2	5	0.2	0	0.0%	0	0.0%	2	40%
Leavenworth Pd #	35,408	20	23	24	0.7	5	25.0%	0	0.0%	5	21%
Tonganoxie Pd	3,609	0	0	1	0.3	0	NA	0	NA	0	0%
Lansing Pd	10,151	4	2	3	0.3	0	0.0%	0	0.0%	1	33%
Basehor Pd	3,009	0	1	3	1.0	0	NA	1	100.0%	1	33%
County Total	72,682	26	28	36	0.5	5	19.2%	1	3.6%	9	25%
Lincoln County											
Sheriff	3,427	0	2	0	0.0	0	NA	1	50.0%	0	NA
County Total	3,427	0	2	0	0.0	0	NA	1	50.0%	0	NA
Linn County											
Sheriff	5,907	2	1	1	0.2	1	50.0%	0	0.0%	0	0%
Mound City Pd #	818	0	0	0	0.0	0	30.0% NA	0	0.0% NA	0	NA
Pleasanton Pd	1,375	0	NR	1	0.7	0	NA NA	NR	NA NR	0	NA 0%
La Cygne Pd	1,375	1	2	6	5.3	0	0.0%	1 1	50.0%	1	0% 17%
Linn Valley Pd	581	0	0	1	3.3 1.7	0	0.0% NA	0	30.0% NA	0	0%
County Total	9,808	3	3	9	0.9	1	33.3%	1	33.3%	1	11%
County Iouai	2,000	3	3	,	0.7	1	33.3 /0	1	33.3 /0	1	11 /0

	2005							N	han of Bananta		
Reporting Agency	Estimated Population*	2003	reported inc 2004	2005	Per / 1,000 Population	2003	Arrest %	2004	ber of Reporte Arrest %	2005	Arrest %
Logan County Sheriff	875	0	0	0	0.0	0	NA	0	NA	0	NA
Oakley Pd	1,961	0	1	0	0.0	0	NA	0	0.0%	0	NA
County Total	2,836	0	1	0	0.0	0	NA	0	0.0%	0	NA
Lyon County											
Sheriff	8,168	5	0	2	0.2	0	0.0%	0	NA	0	0%
Emporia Pd	26,728	21	15	18	0.7	3	14.3%	1	6.7%	6	33%
Emporia State University Pd	N/A	0	0	0	NA	0	NA	0	NA	0	NA
Americus Pd (941)	14/71	0	Ö	NR	NR	0	NA	0	NA	NR	NR
County Total	34,896	26	15	20	0.6	3	11.5%	1	6.7%	6	30%
Mc Pherson County											
Sheriff	7,474	1	0	1	0.1	0	0.0%	0	NA	0	0%
Mc Pherson Pd	13,727	9	9	11	0.8	2	22.2%	6	66.7%	0	0%
Lindsborg Pd	3,316	0	0	0	0.0	0	NA	0	NA	0	NA
Galva Pd (750)	0,0.0	Ö	NR	NR	NR	Ö	NA	NR	NR	NR	NR
Moundridge Pd	1,650	0	0	1	0.6	0	NA	0	NA	0	0%
Marguette Pd #	579	0	0	0	0.0	0	NA	Ō	NA	0	NA
Inman Pd	1,196	0	0	0	0.0	0	NA	0	NA	0	NA
Canton Pd (820)	,	0	NR	NR	NR	0	NA	NR	NR	NR	NR
County Total	27,942	10	9	13	0.5	2	20.0%	6	66.7%	0	0%
Marion County											
Sheriff	5,474	4	1	1	0.2	1	25.0%	0	0.0%	0	0%
Hillsboro Pd	2,759	0	1	0	0.0	0	NA	0	0.0%	0	NA
Marion Pd	2,017	0	0	0	0.0	0	NA	0	NA	0	NA
Peabody Pd	1,325	0	0	1	0.8	0	NA	0	NA	0	0%
Florence Pd	657	0	0	0	0.0	0	NA	0	NA	0	NA
Gossel Pd (550)		0	NR	NR	NR	0	NA	NR	NR	NR	NR
County Total	12,232	4	2	2	0.2	1	25.0%	0	0.0%	0	0%
Marshall County											
Sheriff	4,882	0	1	0	0.0	0	NA	0	0.0%	0	NA
Marysville Pd	3,075	0	1	0	0.0	0	NA	0	0.0%	0	NA
Blue Rapids Pd #	1,050	0	0	0	0.0	0	NA	0	NA	0	NA
Frankfort Pd #	800	0	NR	0	0.0	0	NA	NR	NR	0	NA
Waterville Pd (630)		0	NR	NR	NR	0	NA	NR	NR	NR	NR
County Total	9,807	0	2	0	0.0	0	NA	0	0.0%	0	NA

	2005 Estimated							Num	ber of Report	ed Arrests	
Reporting Agency	Population*	2003	2004	2005	Population	2003	Arrest %	2004	Arrest %	2005	Arrest %
Meade County											
Sheriff	2,978	0	0	1	0.3	0	NA	0	NA	0	0%
Meade Pd (1629)		0	NR	NR	NR	0	NA	NR	NR	NR	NR
County Total	2,978	0	0	1	0.3	0	NA	0	NA	0	0%
Miami County											
Sheriff	16,274	6	6	9	0.6	0	0.0%	1	16.7%	3	33%
Paola Pd	5,178	1	0	1	0.2	0	0.0%	0	NA	0	0%
Osawatomie Pd #	4,615	2	3	1	0.2	1	50.0%	0	0.0%	0	0%
Louisburg Pd	3,008	0	0	1	0.3	0	NA	0	NA	0	0%
County Total	29,075	9	9	12	0.4	1	11.1%	1	11.1%	3	25%
Mitchell County											
Sheriff (2302)		0	NR	NR	NR	0	NA	NR	NR	NR	NR
Beloit Pd	3,794	0	5	1	0.3	0	NA	0	0.0%	0	0%
Cawker City Pd (490)	490	0	NR	NR	NR	0	NA	NR	NR	NR	NR
County Total	4,284	0	5	1	0.2	0	NA	0	0.0%		0%
<b>Montgomery County</b>											
Sheriff	10,804	4	2	0	0.0	0	0.0%	0	0.0%	NR	NR
Coffeyville Pd	10,539	6	1	8	0.8	1	16.7%	0	0.0%	3	38%
Independence Pd	9,439	2	7	6	0.6	0	0.0%	1	14.3%	2	33%
Cherryvale Pd	2,304	0	0	1	0.4	0	NA	0	NA	0	0%
Caney Pd #	2,006	0	0	0	0.0	0	NA	0	NA	0	NA
County Total	35,092	12	10	15	0.4	1	8.3%	1	10.0%	5	33%
Morris County											
Sheriff	3,736	1	1	3	0.8	1	100.0%	0	0.0%	0	0%
Council Grove Pd	2,261	0	0	0	0.0	0	NA	0	NA	0	NA
County Total	5,997	1	1	3	0.5	1	100.0%	0	0.0%	0	0%
<b>Morton County</b>											
Sheriff	737	0	0	1	1.4	0	NA	0	NA	0	0%
Elkhart Pd	2,088	1	1	1	0.5	0	0.0%	1	100.0%	0	0%
Rolla Pd	455	0	0	0	0.0	0	0.0%	0	NA	0	NA
County Total	3,280	1	1	2	0.6	0	0.0%	1	100.0%	0	0%
Nemaha County											
Sheriff	5,897	0	1	0	0.0	0	NA	0	0.0%	0	NA
Sabetha Pd	2,517	0	0	0	0.0	0	NA	0	NA	0	NA
Seneca Pd	2,079	0	0	0	0.0	0	NA	0	NA	0	NA
County Total	10,493	0	1	0	0.0	0	NA	0	0.0%	0	NA

	2005	2005 Rate									
	Estimated	Number of F	Reported Inc	idents	Per / 1,000			Num	ber of Reporte	ed Arrests	
Reporting Agency	Population*	2003	2004	2005	Population	2003	Arrest %	2004	Arrest %	2005	Arrest %
Neosho County											
Sheriff	6,361	0	1	0	0.0	0	NA	1	100.0%	0	NA
Chanute Pd	9,073	4	6	4	0.4	3	75.0%	0	0.0%	0	0%
Erie Pd	1,177	1	0	0	0.0	0	0.0%	0	NA	0	NA
<b>County Total</b>	16,611	5	7	4	0.2	3	60.0%	1	14.3%	0	0%
Ness County											
Sheriff (3090)		0	NR	NR	NR	0	NA	NR	NR	NR	NR
County Total	0	0	NR	NR	NR	0	NA	NR	NR	NR	NR
Norton County											
Sheriff	2,919	0	1	0	0.0	0	NA	0	0.0%	0	NA
Norton Pd	2,899	0	0	0	0.0	0	NA	0	NA	0	NA
County Total	5,818	0	1	0	0.0	0	NA	0	0.0%	0	NA
Osage County											
Sheriff #	8,035	4	3	5	0.6	0	0.0%	1	33.3%	2	40%
Osage City Pd	3,002	0	2	0	0.0	0	NA	1	50.0%	0	NA
Burlingame Pd	1,021	0	0	0	0.0	0	NA	0	NA	0	NA
Carbondale Pd	1,456	2	0	0	0.0	0	0.0%	0	NA	0	NA
Lyndon Pd	1,047	0	0	0	0.0	0	NA	0	NA	0	NA
Overbrook Pd	977	1	0	0	0.0	1	100.0%	0	NA	0	NA
Scranton Marshall #	719	0	0	0	0.0	0	NA	0	NA	0	NA
Melvern Pd	429	0	0	0	0.0	0	NA	0	NA	0	NA
County Total	16,686	7	5	5	0.3	1	14.3%	2	40.0%	2	40%
Osborne County											
Sheriff	2,648	0	1	0	0.0	0	NA	0	0.0%	0	NA
Osborne Pd (1466)		0	NR	NR	NR	0	NA	NR	NR	NR	NR
<b>County Total</b>	2,648	0	1	0	0.0	0	NA	0	0.0%	0	NA
Ottawa County											
Sheriff	3,694	4	2	0	0.0	0	0.0%	2	100.0%	0	NA
Minneapolis Pd	2,044	0	0	0	0.0	0	NA	0	NA	0	NA
Delphos Pd (458)		0	NR	NR	NR	0	NA	NR	NR	NR	NR
County Total	5,738	4	2	0	0.0	0	0.0%	2	100.0%	0	NA
<b>Pawnee County</b>											
Sheriff	2,890	2	0	0	0.0	0	0.0%	0	NA	0	NA
Larned Pd	3,928	1	2	3	0.8	0	0.0%	0	0.0%	2	67%
County Total	6,818	3	2	3	0.4	0	0.0%	0	0.0%	2	67%
<b>Phillips County</b>											
Sheriff	5,602	0	0	2	0.4	0	NA	0	NA	1	50%
County Total	5,602	0	0	2	0.4	0	NA	0	NA	1	50%

	2005				2005 Rate						
	Estimated	Number of F	Reported Inc	idents	Per / 1,000			Num	ber of Reporte	ed Arrests	
Reporting Agency	Population*	2003	2004	2005	Population	2003	Arrest %	2004	Arrest %	2005	Arrest %
<b>Pottawatomie County</b>											
Sheriff	11,965	3	3	5	0.4	1	33.3%	2	66.7%	3	60%
St. Mary's Pd	2,254	0	0	0	0.0	0	NA	0	NA	0	NA
Wamego Pd	4,238	0	0	2	0.5	0	NA	0	NA	2	100%
St. George Pd	477	0	0	0	0.0	0	NA	0	NA	0	NA
County Total	18,934	3	3	7	0.4	1	33.3%	2	66.7%	5	71%
Pratt County											
Sheriff	3,031	0	0	0	0.0	0	NA	0	NA	0	NA
Pratt Pd	6,418	5	5	0	0.0	2	40.0%	1	20.0%	0	NA
County Total	9,449	5	5	0	0.0	2	40.0%	1	20.0%	0	NA
Rawlins County											
Sheriff	1,595	0	1	1	0.6	0	NA	0	0.0%	0	0%
Atwood Pd	1,179	0	5	0	0.0	0	NA NA	2	40.0%	0	NA
County Total	2,774	0	6	1	0.4	0	NA	2	33.3%	0	0%
Reno County											
Sheriff	16,513	4	3	3	0.2	0	0.0%	0	0.0%	0	0%
Hutchinson Pd	41,185	34	3 37	3 27	0.2	1	2.9%	4	10.8%	0	0%
South Hutchinson Pd	2,496	2	0	1	0.7	0	0.0%	0	NA	0	0%
Haven Pd	1,179	0	0	0	0.0	0	NA	0	NA NA	0	NA
Nickerson Pd	,	0	0	0	0.0	0	NA NA	0	NA NA	0	NA NA
	1,176	0	0	0		0					
Buhler Pd	1,341	<b>40</b>	<b>40</b>	31	0.0 <b>0.5</b>	1	NA 2.5%	0	NA <b>10.0%</b>	0 <b>0</b>	NA <b>0%</b>
County Total	63,890	40	40	31	0.5	1	2.5%	4	10.0%	U	U%
Republic County											
Sheriff	3,251	0	1	0	0.0	0	NA	0	0.0%	0	NA
Belleville Pd	1,991	0	0	0	0.0	0	NA	0	NA	0	NA
County Total	5,242	0	1	0	0.0	0	NA	0	0.0%	0	NA
Rice County											
Sheriff	2,770	0	0	1	0.4	0	NA	0	NA	0	0%
Lyons Pd	3,588	0	2	2	0.6	0	NA	0	0.0%	0	0%
Sterling Pd	2,596	0	0	0	0.0	0	NA	0	NA	0	NA
Bushton Pd	301	0	0	0	0.0	0	NA	0	NA	0	NA
Geneseo Pd	272	0	0	0	0.0	0	NA	0	NA	0	NA
Chase Pd	473	0	0	0	0.0	0	NA	0	NA	0	NA
Little River Pd	532	0	0	0	0.0	0	NA	0	NA	0	NA
County Total	10,532	0	2	3	0.3	0	NA	0	0.0%	0	0%
Riley County											
Riley County Pd	63,281	28	32	26	0.4	3	10.7%	4	12.5%	4	15%
Kansas State University Pd**	N/A	0	1	1	NA	0	NA	0	0.0%	1	100%
County Total	63,281	28	33	27	0.4	3	10.7%	4	12.1%	5	19%

	2005				2005 Rate						
	Estimated	Number of I	Reported Inc	idents	Per / 1,000			Num	ber of Reporte	ed Arrests	
Reporting Agency	Population*	2003	2004	2005	Population	2003	Arrest %	2004	Arrest %	2005	Arrest %
Rooks County											
Sheriff	2,031	0	0	0	0.0	0	NA	0	NA	0	NA
Plainville Pd	1,903	0	0	1	0.5	0	NA	0	NA	0	0%
Stockton Pd	1,470	0	0	1	0.7	0	NA	0	NA	0	0%
County Total	5,404	0	0	2	0.4	0	NA	0	NA	0	0%
Rush County											
Sheriff	2,145	0	0	0	0.0	0	NA	0	NA	0	NA
LaCrosse Pd #	1,333	0	NR	0	0.0	0	NA	0	NR	0	NA
County Total	3,478	0	0	0	0.0	0	NA	0	NA	0	NA
Russell County											
Sheriff	2,555	1	1	0	0.0	0	0.0%	0	0.0%	0	NA
Russell Pd	4,446	2	2	0	0.0	0	0.0%	0	0.0%	0	NA
County Total	7,001	3	3	0	0.0	0	0.0%	0	0.0%	0	NA
Saline County											
Sheriff	7,512	4	2	1	0.1	3	75.0%	2	100.0%	0	0%
Salina Pd	46,098	38	43	36	0.8	20	52.6%	7	16.3%	8	22%
Assaria Pd (451)		0	NR	NR	NR	0	NA	0	NR	NR	NR
County Total	53,610	42	45	37	0.7	23	54.8%	9	20.0%	8	22%
Scott County											
Sheriff	1,150	1	0	0	0.0	1	100.0%	0	NA	0	NA
Scott City Pd	3,557	1	1	2	0.6	1	100.0%	0	0.0%	0	0%
County Total	4,707	2	1	2	0.4	2	100.0%	0	0.0%	0	0%
Sedgwick County											
Sheriff #	41,425	13	7	15	0.4	1	7.7%	0	0.0%	1	7%
Derby Pd	20,394	3	10	5	0.2	2	66.7%	3	30.0%	2	40%
Haysville Pd	9,659	4	5	2	0.2	1	25.0%	3	60.0%	0	0%
Wichita Pd	355,011	248	239	205	0.6	43	17.3%	62	25.9%	51	25%
Valley Center Pd	5,387	0	1	3	0.6	0	NA	0	0.0%	2	67%
Wichita State University Pd	N/A	2	1	0	NA	0	0.0%	0	0.0%	0	NA
Colwich Pd	1,304	0	NR	0	0.0	0	NA	NR	NR	0	NA
Eastborough Pd	800	0	0	0	0.0	0	NA	0	NA	0	NA
Cheney Pd	1,850	0	0	0	0.0	0	NA	0	NA	0	NA
Clearwater Pd	2,199	0	0	0	0.0	0	NA	0	NA	0	NA
Goddard Pd	3,207	0	3	1	0.3	0	NA	0	0.0%	0	0%
Mount Hope Pd	840	0	0	0	0.0	0	NA	0	NA	0	NA
Maize Pd	2,125	0	0	0	0.0	0	NA	0	NA	0	NA
Park City Pd	7,024	3	7	3	0.4	2	66.7%	3	42.9%	1	33%
Bel Aire Pd	6,552	0	0	0	0.0	0	NA	0	NA	0	NA
Andale	794	0	1	0	0.0	0	NA	0	0.0%	0	NA
County Total	458,571	271	273	234	0.5	49	18.1%	71	26.0%	57	24%

	2005				2005 Rate						
	Estimated	Number of I	Reported Inc	idents	Per / 1,000			Num	ber of Reporte	ed Arrests	
Reporting Agency	Population*	2003	2004	2005	Population	2003	Arrest %	2004	Arrest %	2005	Arrest %
Seward County											
Sheriff	3,029	1	1	1	0.3	0	0.0%	1	100.0%	0	0%
Liberal Pd	20,286	10	11	17	0.8	3	30.0%	5	45.5%	6	35%
County Total	23,315	11	12	18	0.8	3	27.3%	6	50.0%	6	33%
<b>Shawnee County</b>											
Sheriff	46,592	13	7	8	0.2	2	15.4%	1	14.3%	1	13%
Topeka Pd**	122,218	82	50	50	0.4	NR	NR	NR	NR	12	24%
Rossville Pd	996	0	0	0	0.0	0	NA	0	NA	0	NA
Auburn PD	1,129	NR	0	0	0.0	NR	NR	0	NA	0	NA
Washburn Univ PD	NA	NR	NR	1	NA	NR	NR	NR	NR	0	0%
Silver Lake Pd (1358)		NR	NR	NR	NR	NR	NR	NR	NR	NR	NR
Topeka USD 501	NA	NR	NR	0	NA	NR	NR	NR	NR	0	NA
Topeka Fire & Arson	NA	NR	0	0	NA	NR	NA	0	NA	0	NA
Metro Topeka Airport Authority	NA	0	0	0	NA	0	NA	0	NA	0	NA
County Total	170,935	95	57	59	0.3	2	2.1%	1	1.8%	13	22%
Sheridan County											
Sheriff	1,461	0	0	0	0.0	0	NA	0	NA	0	NA
Hoxie Pd	1,162	0	0	0	0.0	0	NA NA	0	NA NA	0	NA
County Total	2,623	0	0	0	0.0	0	NA NA	0	NA NA	0	NA
Sherman County											
Sheriff	1,690	0	0	1	0.6	0	NA	0	NA	1	100%
Goodland Pd	4,549	2	3	2	0.4	0	0.0%	1	33.3%	1	50%
	<b>6,239</b>	2	3	3	0.4	0				2	67%
County Total	0,239	2	3	3	0.5	U	0.0%	1	33.3%	2	0/%
Smith County											
Sheriff	2,430	0	0	2	0.8	0	NA	0	NA	0	0%
Smith Center Pd (1763)		0	NR	NR	NR	0	NA	0	NR	NR	NR
County Total	2,430	0	0	2	0.8	0	NA	0	NA	0	0%
Stafford County											
Sheriff	1,721	0	0	0	0.0	0	NA	0	NA	0	NA
Stafford Pd	1,081	0	0	0	0.0	0	NA	0	NA	0	NA
St. John Pd	1,228	0	0	0	0.0	0	NA	0	NA	0	NA
Macksville Pd	497	0	1	0	0.0	0	NA	0	0.0%	0	NA
County Total	4,527	0	1	0	0.0	0	NA	0	0.0%	0	NA
Stanton County											
Sheriff	2,382	2	0	1	0.4	0	0.0%	0	NA	1	100%
<b>County Total</b>	2,382	2	0	1	0.4	0	0.0%	0	NA	1	100%
Stevens County											
Sheriff	1,805	0	0	1	0.6	0	NA	0	NA	0	0%
Hugoton Pd	3,734	0	1	1	0.3	0	NA	1	100.0%	1	100%
County Total	5,539	0	1	2	0.4	0	NA	1	100.0%	1	50%
County Iour	2,227	v	•	-	V	v	T 47 F	•	100.070	•	2070

	2005										
	Estimated		•		Per / 1,000				ber of Reporte		
Reporting Agency	Population*	2003	2004	2005	Population	2003	Arrest %	2004	Arrest %	2005	Arrest %
<b>Sumner County</b>											
Sheriff	10,151	1	1	5	0.5	0	0.0%	1	100.0%	5	100%
Wellington Pd	8,305	1	3	7	0.8	0	0.0%	0	0.0%	2	29%
Belle Plaine Pd	1,655	0	1	1	0.6	0	NA	1	100.0%	0	0%
Mulvane Pd	1,064	1	1	2	1.9	0	0.0%	0	0.0%	1	50%
Caldwell Pd	1,246	0	0	0	0.0	0	NA	0	NA	0	NA
Conway Springs Pd	1,285	0	0	0	0.0	0	NA	0	NA	0	NA
Oxford Pd	1,138	0	0	0	0.0	0	NA	0	NA	0	NA
Argonia Pd (513)		0	NR	NR	NR	0	NA	NR	NR	NR	NR
County Total	24,844	3	6	15	0.6	0	0.0%	2	33.3%	8	53%
Thomas County											
Sheriff #	2,613	0	3	0	0.0	0	NA	0	0.0%	0	NA
Colby Pd #	5,162	5	2	3	0.6	1	20.0%	1	50.0%	1	33%
County Total	7,775	5	5	3	0.4	1	20.0%	1	20.0%	1	33%
Trego County											
Sheriff	1,342	0	0	0	0.0	0	NA	0	NA	0	NA
Wakeeney Pd	1,827	0	0	0	0.0	0	NA	0	NA	0	NA
County Total	3,169	0	0	0	0.0	0	NA	0	NA	0	NA
Wabaunsee County											
Sheriff	4,684	2	0	4	0.9	1	50.0%	0	NA	3	75%
Alma Pd #	771	0	0	0	0.0	0	NA	0	NA	0	NA
Eskridge Pd	581	0	0	0	0.0	0	NA	0	NA	0	NA
Alta Vista Pd	432	0	0	0	0.0	0	NA	0	NA	0	NA
Maple Hill Pd	493	0	NR	0	0.0	0	NA	NR	NR	0	NA
County Total	6,961	2	0	4	0.6	1	50.0%	0	NA	3	75%
Wallace County											
Sheriff	1,584	0	0	0	0.0	0	NA	0	NA	0	NA
<b>County Total</b>	1,584	0	0	0	0.0	0	NA	0	NA	0	NA
Washington County											
Sheriff	6,128	1	1	0	0.0	1	100.0%	1	100.0%	0	NA
<b>County Total</b>	6,128	1	1	0	0.0	1	100.0%	1	100.0%	0	NA
Wichita County											
Sheriff	2,368	1	0	0	0.0	1	100.0%	0	NA	0	NA
<b>County Total</b>	2,368	1	0	0	0.0	1	100.0%	0	NA	0	NA

	2005			2005 Rate orted Incidents Per / 1,000							
	Estimated	Number of F	Reported Inc	idents	Per / 1,000			Num	ber of Reporte	ed Arrests	
Reporting Agency	Population*	2003	2004	2005	Population	2003	Arrest %	2004	Arrest %	2005	Arrest %
Wilson County											
Sheriff	4,784	3	NR	0	0.0	1	33.3%	NR	NR	0	NA
Fredonia Pd	2,496	1	1	0	0.0	0	0.0%	0	0.0%	0	NA
Neodesha Pd	2,699	1	0	1	0.4	0	0.0%	0	NA	0	0%
County Total	9,979	5	1	1	0.1	1	20.0%	0	0.0%	0	0%
Woodson County											
Sheriff	2,072	0	0	0	0.0	0	NA	0	NA	0	NA
Yates Center Pd	1,493	1	0	0	0.0	1	100.0%	0	NA	0	NA
County Total	3,565	1	0	0	0.0	1	100.0%	0	NA	0	NA
Wyandotte County											
Sheriff	N/A	0	0	0	N/A	0	NA	0	NA	0	NA
Bonner Springs Pd	6,912	4	0	1	0.1	1	25.0%	0	NA	0	0%
Kansas City Pd**	145,491	81	109	100	0.7	0	0.0%	35	32.1%	31	31%
Edwardsville Pd	4,510	1	2	1	0.2	1	100.0%	0	0.0%	0	0%
Kansas University Med Ctr Pd	N/A	0	1	0	NA	0	NA	0	0.0%	0	NA
Wyandotte Co Park Rangers	N/A	0	0	0	NA	0	NA	0	NA	0	NA
County Total	156,913	86	112	102	0.7	2	2.3%	35	31.3%	31	30%
State Agencies											
Kansas Bureau of Investigation		0	2	2	N/A	0	NA	0	0.0%	1	50%
Kansas Wildlife and Parks		1	0	0	N/A	0	0.0%	0	NA	0	NA
Kansas Highway Patrol		0	0	0	N/A	0	NA	0	NA	0	NA
<b>Total State Agencies</b>	0	1	2	2	N/A	0	0.0%	0	0.0%	1	50%
State Total	2,698,851	1,134	1,153	1,099	0.4	232	20.5%	246	21.3%	266	24%

<sup>\*</sup> Population estimates received from the Federal Bureau of Investigation on a yearly basis.

\*\*This data was submitted by summary sheet for 2005 or a combination of electronic and summary.

# Did not report complete data in 2005



# Rape Victim Characteristics\* 2005

												Percent
Se	x of Victim	1			F	Race of	Victim					Of
Age	Female	Male	Unknown	Total	White	Black	Indian	Asian	Other	Unknown	Total	Total
					l							
Under 10	75	7	0	82	65	14	2	0	0	1	82	9.3%
10-14	188	6	0	194	169	16	7	1	0	1	194	22.1%
15-19	197	4	0	201	181	17	3	0	0	0	201	22.9%
20-24	164	0	0	164	152	9	1	2	0	0	164	18.7%
25-29	69	0	0	69	61	8	0	0	0	0	69	7.9%
30-34	43	0	0	43	36	6	0	1	0	0	43	4.9%
35-39	38	0	0	38	34	3	1	0	0	0	38	4.3%
40-44	36	0	0	36	34	2	0	0	0	0	36	4.1%
45-49	23	0	0	23	20	2	0	1	0	0	23	2.6%
50-54	13	0	0	13	12	1	0	0	0	0	13	1.5%
55-59	4	0	0	4	4	0	0	0	0	0	4	0.5%
60-64	0	0	0	0	0	0	0	0	0	0	0	0.0%
65-69	1	0	0	1	1	0	0	0	0	0		0.0%
	0		_	'		0		0		0		
70-74	-	0	0	_ ~	0	-	0	-	0		0	0.0%
75 Plus	7	0	0	7	7	0	0	0	0	0	7	0.8%
Unknown	2	0	1	3	1	0	0	0	0	2	3	0.3%
Total	860	17	1	878	777	78	14	5	0	4	878	100.0%



# Rape Offender Characteristics\* 2005

												Percent
Sex of Offender Race of Offender						Of						
Age	Female	Male	Unknown	Total	White	Black	Indian	Asian	Other	Unknown	Total	Total
		_	_	_		_		_	_	_	l .	
Under 10	0	0	0	0	0	0	0	0	0	0	0	0.0%
10-14	6	39	0	45	33	10	0	0	0	2	45	4.7%
15-19	4	202	0	206	155	34	15	1	0	1	206	21.6%
20-24	1	163	1	165	129	22	5	2	0	7	165	17.3%
25-29	2	105	0	107	82	23	1	0	0	1	107	11.2%
30-34	3	81	0	84	65	18	0	1	0	0	84	8.8%
35-39	2	78	0	80	68	9	1	2	0	0	80	8.4%
40-44	0	71	0	71	49	18	3	0	0	1	71	7.4%
45-49	2	44	0	46	32	13	0	1	0	0	46	4.8%
50-54	0	18	0	18	13	5	0	0	0	0	18	1.9%
55-59	0	11	0	11	10	1	0	0	0	0	11	1.2%
60-64	0	3	0	3	3	0	0	0	0	0	3	0.3%
			-		_	-		-		-	1	
65-69	0	2	0	2	2	0	0	0	0	0	2	0.2%
70-74	0	2	0	2	2	0	0	0	0	0	2	0.2%
75 Plus	0	1	0	1	1	0	0	0	0	0	1	0.1%
Unknown	0	79	34	113	46	17	0	0	0	50	113	11.8%
Total	20	899	35	954	690	170	25	7	0	62	954	100.0%
iotai	20	099	33	954	090	170	25	,	U	02	954	100.0%

<sup>\*</sup>Agencies that submitted summary sheets did not fill out characteristic sheets.



Rape
Relationship of Victim to Offender
2005

Relationship*	2005	Percent Of Total
Spouse	26	2.1%
Common-Law Spouse	4	0.3%
Parent	1	0.1%
Child	33	2.6%
Sibling	18	1.4%
Grandparent	1	0.1%
Grandchild	4	0.3%
In-Law	8	0.6%
Stepparent	3	0.2%
Stepchild	18	1.4%
Step-Sibling	14	1.1%
Other Family Member	43	3.4%
Acquaintance	447	35.3%
Friend	76	6.0%
Neighbor	15	1.2%
Babysittee	2	0.2%
Boyfriend / Girlfriend	153	12.1%
Child of Boyfriend / Girlfriend	7	0.6%
Homosexual Relationship	0	0.0%
Ex-Spouse	10	0.8%
Employee	6	0.5%
Employer	0	0.0%
Otherwise Known	51	4.0%
Relationship Unknown	161	12.7%
Stranger	165	13.0%
Total	1,266	100.0%

<sup>\*</sup>Relationship of victims to offenders are counted for each victim to each offender in an incident. Since there are incidents where there are more than one suspect this may result in the totals for this table not matching incident totals seen elsewhere in this publication.



#### Rape Location of Incident 2005

		Percent
Location of Offense	2005	Of Total
Parking Lot / Garage	15	1.36%
Street	24	2.18%
Alley	7	0.64%
Highway	4	0.36%
Rural Road	7	0.64%
Vacant City Lot	2	0.18%
Abandoned Structure	3	0.27%
Single Residence	607	55.23%
Multiple Residence	251	22.84%
Nursing Care / Facility	14	1.27%
Dormitory / Sorority / Fraternity	7	0.64%
College / University / Proprietary School	2	0.18%
All Other Schools	6	0.55%
Church / Synagogue / Temple	3	0.27%
Government / Public Building	3	0.27%
Jail/Prison	2	0.18%
Hospital	10	0.91%
Pharmacy / Doctor Office	0	0.00%
Bank / Savings Loan	0	0.00%
Bank Teller Machine	0	0.00%
Commercial / Office Building	8	0.73%
Service / Gas Station	1	0.09%
Convenience Store	1	0.09%
Department / Discount Store	0	0.00%
Grocery / Supermarket	0	0.00%
Speciality Store	4	0.36%
Mall Commons	0	0.00%
Tavern / Bar / Liquor	2	0.18%
Restaurant	4	0.36%
Hotel / Motel / Inn	20	1.82%
Air / Bus / Terminal	1	0.09%
Storage / Warehouse	1	0.09%
Park Buildings / Shelters	5	0.45%
Open Area	20	1.82%
Lake / Waterway / River	0	0.00%
Construction Site	1	0.09%
Temporary Structure	2	0.18%
Vehicle*	34	3.09%
Other	28	2.55%
Total	1,099	100.0%

<sup>\*</sup> premise for vehicle was disolved June 05

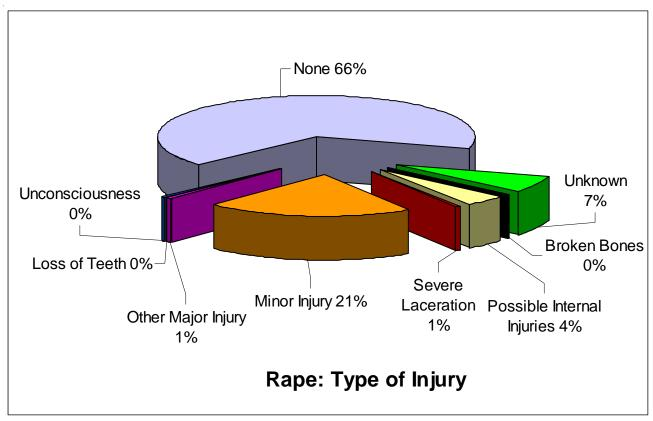
#### Rape Weapon Used 2005

Type of Weapon	2005	Percent Of Total
Firearm	6	0.5%
Handgun	7	0.6%
Rifle	0	0.0%
Shotgun	0	0.0%
Knife / Other Cutting Instrument	26	2.4%
Blunt Object	2	0.2%
Motor Vehicle	0	0.0%
Personal Weapon (Hands, Feet, Fist, Etc)	693	63.1%
Poison	0	0.0%
Explosive	0	0.0%
Fire / Incendiary Device	0	0.0%
Drugs / Narcotics	3	0.3%
Asphyxiation	0	0.0%
Other Weapons	33	3.0%
None	175	15.9%
Unknown	154	14.0%
Total	1,099	100.0%

#### Rape Type of Injury 2005

Type of Injury*	Number	Percent Of Total
Broken Bones	2	0.2%
Possible Internal II	nj 47	4.1%
Severe Laceration	8	0.7%
Apparent Minor Inj	240	21.1%
Other Major Injury	6	0.5%
Loss of Teeth	0	0.0%
Unconsciousness	5	0.4%
None	753	66.2%
Unknown	76	6.7%
Total	1,137	100.0%

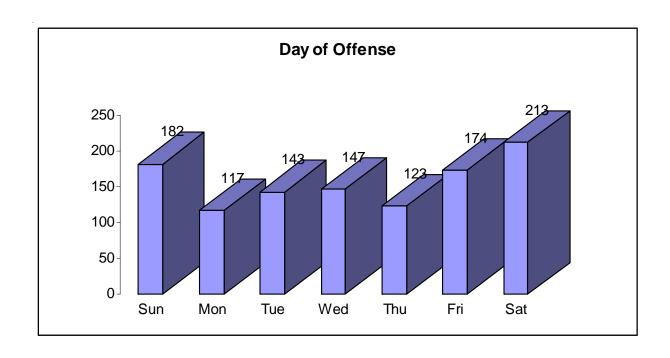
Topeka Pd reports 42 unknown; KCK 30 unknown \*more than one injury may be reported per incident





Rape Day of Offense 2005

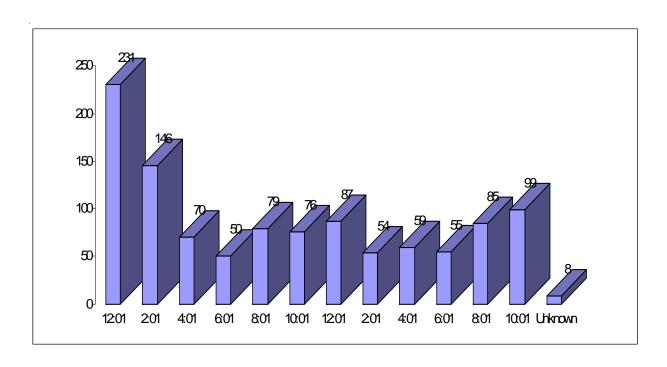
Day of Offense	2005	Percent Of Total
Sunday	182	16.6%
Monday	117	10.6%
Tuesday	143	13.0%
Wednesday	147	13.4%
Thursday	123	11.2%
Friday	174	15.8%
Saturday	213	19.4%
Total	1,099	100.0%





Rape Time of Day 2005

			Percent
Time		2005	Of Total
1001		004	04.00/
12:01	AM - 2:00 AM	231	21.0%
2:01	AM - 4:00 AM	146	13.3%
4:01	AM - 6:00 AM	70	6.4%
6:01	AM - 8:00 AM	50	4.5%
8:01	AM - 10:00 AM	79	7.2%
10:01	AM - 12:00 PM	76	6.9%
12:01	PM - 2:00 PM	87	7.9%
2:01	PM - 4:00 PM	54	4.9%
4:01	PM - 6:00 PM	59	5.4%
6:01	PM - 8:00 PM	55	5.0%
8:01	PM - 10:00 PM	85	7.7%
10:01	PM - 12:00 AM	99	9.0%
Unknow	/n	8	0.7%
Total		1,099	100.0%

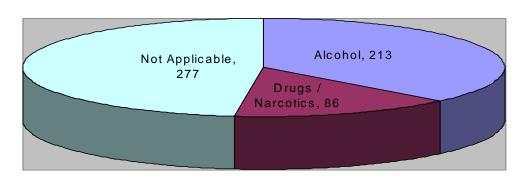




# Rape Offender Suspected of Using 2005

Type of Usage	Number	Percent Of Total
Alcohol	213	37.0%
Drugs / Narcotics	86	14.9%
Computer	0	0.0%
Not Applicable	277	48.1%
Total	576	100.0%

#### Offender Suspected of Using



<sup>\*</sup>offender is suspected of using computer to assist in commission of a crime.